



# NATMEC Improving Traffic Data Collection, Analysis, and Use

June 21–24, 2010

Sheraton Seattle Hotel Seattle, Washington

**Organized by** Transportation Research Board

**Supported by** Federal Highway Administration Office of Highway Policy Information

**Cosponsored by** American Association of State Highway and Transportation Officials

#### www.NATMEC.org

#### **Exhibitors**

CA Traffic Limited CASE Systems, Inc. **Chaparral Systems Corporation Diamond Traffic Products** Digital Traffic Systems, Inc. ECM Inc. Eco-Counter Econolite Federal Signal Technologies FHWA Office of Highway Policy Information **Global Traffic Technologies** Image Sensing Systems Canada International Road Dynamics Inc. JAMAR Technologies, Inc. Kistler Instrument Corp. Measurement Specialties Inc. Metrocount USA **Miovision Technologies** MS2 Peek Traffic Corporation **PTV** America Sensys Networks Southern Traffic Services. Inc. **TDC Systems** The Traffic Group, Inc. **TimeMark Incorporated** Transmetric America, Inc.

For information on exhibiting, see www.NATMEC.org or contact Julie Miller, jmiller@nas.edu, (202) 334-2362.

#### **Conference Planning Committee**

Shawn M. Turner, Texas Transportation Institute, *Chair* Ed Christopher, Federal Highway Administration Nicholas Compin, California Department of Transportation Don R. Crownover, Oregon Department of Transportation Harshad R. Desai, D Consulting David W. Gardner, Ohio Department of Transportation Laine Heltebridle, Pennsylvania Department of Transportation Steven Jessberger, Federal Highway Administration Meng Li, California Partners for Advanced Transit and Highways Kurt B. Matias, New York State Transportation Research Council Catherine C. McGhee, Virginia Transportation Research Council Christopher M. Monsere, Portland State University Deborah A. Morgan, Maine Department of Transportation Deena Platman, Portland Metro James Pol, RITA, U.S. Department of Transportation Jonathan D. Regehr, Montufar and Associates John Rosen, Washington State Department of Transportation Thomas Schinkel, Virginia Department of Transportation Elizabeth Stolz, Colorado Department of Transportation

TRB Staff Tom Palmerlee Matthew Miller Bruce Millar Julie Miller

#### A Must-Attend Conference for Anyone Interested in Traf.c Data

hether you collect, manage, analyze, or use traffic data, take advantage of NATMEC 2010 to get timely and relevant information. Exchange information and share ideas in the sessions. See commercial exhibits to learn about the latest in equipment and tools for collecting, managing, and analyzing traffic data. Most of all, use networking and social opportunities throughout the conference, whether you want to meet with industry experts or simply catch up with existing colleagues.



Turner

If you are a state or regional traffic data collector, traffic data user, manager of data programs, or vendor, your input will help NATMEC continue to be the premier venue for sharing experiences on effectively monitoring traffic flow, whether for operational decision making, planning, or program management. I look forward to visiting with you throughout the conference!

-Shawn M. Turner Conference Planning Team Chair Texas Transportation Institute

> PowerPoint presentations will be posted on the web approximately two weeks after the conference.

> > www.NATMEC.org

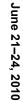
# **Opening Reception and Exhibits**

Monday, June 21, 5:30 p.m.-7:00 p.m., Grand Ballroom See page 16 for exhibit hall hours and floor plan.

# Inaugural Tour de NATMEC

Thursday, June 24, 2:30 p.m.-5:30 p.m.

You are invited to stay an extra afternoon and enjoy the Seattle sights on two wheels! This easy-paced bike tour will take in scenic and often unseen parts of the city and surrounding environs. We are planning to rent bikes in Seattle, so all you need to bring is comfortable pedaling clothing. RSVP to Shawn M. Turner (shawn-turner@tamu.edu) to confirm your attendance and reserve a bike.





# TRB COMMITTEE MEETINg S

All TRB committee meetings are open to all conference attendees.

#### Monday, June 21

9:30 a.m.-4:30 p.m., Juniper

#### **Regional Transportation Systems Management and Operations**

This committee is concerned with regional transportation systems management to maximize transportation system performance in metropolitan areas, including coordinated and integrated decision-making approaches to operations and the harmonization of operations with planning, construction, preservation, and maintenance of transportation facilities.

11:00 a.m.–11:45 a.m., *Madrona (members only)* TRB Data Section Strategic Planning

Noon–2:00 p.m., *Madrona (members only)* TRB Data and Information Systems Section Executive Board Meeting

#### Tuesday, June 22

#### 7:00 a.m.-8:15 a.m., Cedar

#### **Urban Transportation Data and Information Systems Committee**

With an interest in the design, collection, analysis, and reporting of transportation supply and demand data needed for urban and metropolitan transportation planning efforts, this committee is focusing particularly on development of the data requirements of new and innovative techniques for measuring and monitoring the performance of metropolitan transportation systems as well as on evaluation of changes in demographic and urban travel characteristics. In terms of household and other transportation surveys, the committee is concerned with the analysis, reporting, archiving, and dissemination of results and data products. The committee is also interested in the effective use of census and other federal secondary data sources in metropolitan transportation planning and is concerned with advancements in information systems and information technology for the improved dissemination and sharing of knowledge about metropolitan transportation systems and urban travel behavior.

#### 12:15 p.m.-1:45 p.m., Cedar

#### Highway Traff c Monitoring Committee

This committee is concerned with all aspects of research in the fields of highway traffic monitoring, including detection, counting, classification, and in-motion weighing of highway vehicles. Its scope encompasses the full range of monitoring technology, including traffic sensors (both intrusive and nonintrusive), installation materials and techniques, signal processing algorithms, analysis and reporting techniques, and comprehensive monitoring programs. The committee is also concerned with highway monitoring standards to ensure the applicability and quality of traffic data in all its applications.

#### Wednesday, June 23

7:00 a.m.–8:15 a.m., Cedar Archived Data User Service Subcommittee

#### 12:15 p.m.-1:45 p.m., Cedar

#### Statewide Transportation Data and Information Systems Committee

The committee's scope includes research and technology transfer activities pertaining to statewide transportation planning data and information systems for all modes of transportation. A primary concern is the capability of information systems to integrate various transportation-related data sources into a strategic multimodal information database for statewide transportation planning. The committee serves as a forum for discussion of current planning data activities.

#### Thursday, June 24

7:00 a.m.–8:15 a.m., *Cedar* Weigh-in-Motion Subcommittee



June 21–24, 2010

# **ASSOCIATED CONFERENCE ACTIVITIES**

#### **Pooled Fund Meeting**

#### Monday, June 21, 7:00 a.m.-9:00 a.m., Juniper

Evaluation of Nonintrusive Traff c Detection Technologies, Phase III (members only)

The Minnesota Department of Transportation (Mn/DOT), with funding and technical guidance from 13 other states, is implementing a continuation of the "Evaluation of Non-Intrusive Technologies for Traffic Detection" (NIT Phase III) pooled fund project. The goals of this phase are to conduct focused field tests of nonintrusive technologies and examine the traffic data collection capabilities of each sensor, including collection of volume speed and classification data. This meeting is the closeout and final meeting of the pooled fund. The meeting is intended only for stakeholders of the fund. If conference participants want to know the results of the study, they can attend the breakout session scheduled at the conference. For more information on the project, contact Jerry Kotzenmacher (Mn/DOT), jerry.kotzenmacher@dot.state.mn.us, or Steven Jessberger (FHWA) at steven.jessberger@dot.gov.

#### Monday, June 21, 9:30 a.m.-5:00 p.m., Aspen

**Considering a National Speed Data Program: An FHWA Workshop** (workshop is currently full) With increased emphasis on performance-driven funding and growing public demand for accountability associated with transportation investments, FHWA is evaluating the feasibility of establishing a national speed data collection and reporting program. The proposed program would provide monthly speed trends at the national level to evaluate travel trend and travel conditions. This workshop will examine expected applications of the speed data and potential challenges. It will build on the November 4, 2009, FHWA Speed Data Summit. The workshop is open, with a registration fee. Registration is complimentary to potential cooperating public traffic data agencies. Registration is limited. For more information, contact Tom Palmerlee, TRB, 202-334-2907.

#### Tuesday, June 22, 1:30 p.m.-4:00 p.m.

#### Tour of the University of Washington Transportation Lab

Transportation Northwest (TransNow) at the University of Washington is pleased to invite NATMEC attendees to tour their new transportation lab, which includes a new Smart Transportation Applications and Research (STAR) Lab, a freight performance measures and logistics lab, and a sustainable transportation infrastructure lab. Researchers will offer brief presentations on the following projects: DriveNet traffic and freight travel time database, real-time arterial traffic congestion map, ALEDA loop detector error correction device, loop error correction software, video detection of pedestrians, and other ITS projects.

There will be no fee for the tour, which will take place on Tuesday afternoon, June 22, departing from the conference hotel at 1:30 p.m. and returning in time for the 4:00 p.m. session. TransNow will provide transportation from the conference hotel to the lab. On-site registration for the tour will be available, but to ensure a space (and allow us to arrange adequate transportation), please send an e-mail to Vanessa Collier (sailorv@u.washington.edu; 206-685-7574) if you would like to participate in this tour.

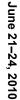
Tuesday, June 22, 5:30 p.m.–6:30 p.m., *Cedar*  **Highway Performance Monitoring System (HPMS) Listening Session** David Winter, Federal Highway Administration 1 2

Wednesday, June 23, 2:00 p.m.–3:30 p.m., *Cedar* ASTM Subcommittee on Traff c Monitoring Devices

#### **Pooled Fund Meeting**

Wednesday, June 23, 6:00 p.m.–9:00 p.m., *Cedar* Loop- and Length-Based Classif cation (members only)

The Minnesota Department of Transportation (Mn/DOT) is the lead agency for a pooled fund project to determine the feasibility of a common length-based algorithm for Length-Based Vehicle Classification (LBVC). The pooled fund also seeks to determine the optimum loop characteristics to help DOTs collect accurate vehicle lengths. This is the second meeting of the pooled fund, during which the project scope will be finalized, and is intended only for stakeholders of the fund. If conference participants wish to join the pooled fund or attend the meeting, they should contact Gene Hicks (Mn/DOT), gene.hicks@state.mn.us, or Steven Jessberger (FHWA) at steven.jessberger@dot.gov.





# **PROg RAM SESSIONS**

#### Tuesday, June 22

8:30 a.m.–10:00 a.m., *Willow* **Opening Session** Shawn M. Turner, Texas Transportation Institute, *presiding* 

**Traff c Data: Value and Challenges** Paula Hammond, Washington Department of Transportation

growing National Traff c Data Needs David R. Winter, Federal Highway Administration





10:00 a.m.-4:00 p.m., *Grand Ballroom* Exhibit Hall Open

10:30 a.m.–noon, *Willow A*  **Traff c Monitoring Fundamentals: Back to the Basics!** David W. Gardner, Ohio Department of Transportation, *presiding* 

The traffic monitoring community has seen an increased demand in the amount and type of data collected. A number of advances in equipment and software applications have made collecting these data much more efficient; however, we need to ensure continued focus on the basics of traffic monitoring. This session will touch on subjects that relate to the core functions of traffic monitoring programs, including administration, data collection techniques, reporting, and sensors.

Collecting Manual Traff c Studies by Video Don R. Crownover, Oregon Department of Transportation Washington State Permanent Traff c Recorder Site Installation Best Practices Jim Stack, Washington State Department of Transportation Managing Changing Core Priorities of Illinois Traff c Monitoring Program Rob E. Robinson, Illinois Department of Transportation

10:30 a.m.–noon, *Aspen* **Congestion Monitoring and Analysis: Tools and Techniques, Part 1** Daniela Bremmer, Washington State Department of Transportation, *presiding* 

The use of congestion and performance monitoring is increasing among public agencies in the United States. This session includes several excellent examples of congestion monitoring at the national, state, and regional levels. Several of the presentations in this session were also included in the Workshop on Innovations in Congestion Monitoring, cosponsored by TRB's Performance Measures Committee in Beijing, October 2009.

 Analyzing 2008 Travel Times in Central Puget Sound
 Katherine Boyd, Washington State Department of Transportation
 Using Private Sector Companies' Traff c Data in Regional Mobility Monitoring and Transportation Planning
 Wang Zhang, Maricopa Association of Governments



Tuesday, June 22, 2010

Portal 2.0: Toward Next-g eneration Archived Data User Service Kristin A. Tufte, Portland State University Congestion Performance Monitoring in Beijing Huimin Wen, Beijing Transportation Research Center, China

10:30 a.m.–noon, *Willow B* Federal Traff c Data Programs and Activities Ed Christopher, Federal Highway Administration, *presiding* 

Federal programs are constantly changing to meet customer requirements. Knowledgeable program experts will provide you with their perspective on the latest information about federal traffic data programs and activities and the most recent changes.

Traff c Monitoring in National Park Service Butch Street, National Park Service FHWA Off ce of Highway Policy Information Update Tianjia Tang, Federal Highway Administration The 2010 Highway Performance Monitoring System Ralph A. Gillmann, Federal Highway Administration Current Status of Motorcycle Data Collection and Reporting Harshad R. Desai, D Consulting

Noon–1:30 p.m., *Grand Ballroom* 

2:00 p.m.–3:30 p.m., *Grand Ballroom*  **Traff c Data Issues and Application Posters** Ed Christopher, Federal Highway Administration, *presiding* Poster Session

A cross-section of expert traffic data collectors, users, and managers presents research, projects, and initiatives; attendees can meet one-on-one with the presenters to discuss questions.

- 1) The FHWA Truck Weight Study (TWS) David L. Jones, Federal Highway Administration
- 2) Freight Performance Measures Web Tool Jeffrey Bradford Short, American Transportation Research Institute
- Reidentif cation of Vehicle Magnetic Signatures Karric Kwong, Sensys Networks
- 4) Techniques to Visualize and Monitor Performance of Transit Fleets in Congested Urban Areas Wei Feng, Portland State University
- 5) Counting Motorcycles and Estimating Motorcycle Vehicle Miles Traveled (VMT) Herbert Weinblatt, Cambridge Systematics, Inc.
- 6) Deformation-Based Vehicle Detection and Weigh-In-Motion Sensors Gregory Raymond Miller, University of Washington
- 7) High-Resolution Detector Data Collection and Storage for Real-Time Intersection Performance Measurement Yao-Jan Wu, University of Washington
- 8) A Video-Based System for Collecting Traff c Parameters from Low-Height Cameras Stan Birchfield, Clemson University
- 9) It's 2010, Do You Know What Your WIM Is Doing? James Kramer, Michigan Department of Transportation
- **10) Using g PS and Public Sensor Data for Real-Time Traff c** Andre Gueziec, Triangle Software LLC
- 11) Traff c Monitoring Research—The LTPP Experience Deborah Walker, Federal Highway Administration
- **12) Using Private Sector Traff c Speed Data in TTI's 2010 Urban Mobility Report** Timothy J. Lomax, Texas Transportation Institute



2:00 p.m.–3:30 p.m., *Aspen* **Congestion Monitoring and Analysis: Tools and Techniques, Part 2** Walter H. Kraft, Eng-Wong Taub and Associates, *presiding* 

Demand for highway travel by Americans continues to grow, adding more and more stress to our limited capacity in the form of congestion. This is the second session focusing on several of the latest data innovations to deal with this nationwide congestion phenomenon.

Adding Arterial Data to Freeway ADMS Karl Petty, Berkeley Transportation Systems Concurrent Monitoring, Analysis, and Visualization of Freeway and Arterial Performance for Recurring and Nonrecurring Conditions Robert M. Winick, Motion Maps, LLC Integrated Data System Structure for Active Traff c Management: Planning and Operation Xiao-Yun Lu, University of California, Berkeley

2:00 p.m.-3:30 p.m., Willow B

Traff c Data at Washington State DOT: Meeting Emerging Needs Catherine C. McGhee, Virginia Transportation Research Council, *presiding* 

Traffic data customers exist throughout agencies. Understanding how data are used and customer requirements for accuracy and temporal and spatial distribution is key to designing a data collection program that provides the most benefit to the largest number of users. Washington State presents several data user perspectives, including future data elements and analysis improvements that could more completely meet the needs of all data users.

Traff c Data Customers: Performance MeasurementDaniela Bremmer, Washington State Department of TransportationEmerging Customers for Traff c Data at Washington State Department of TransportationMark E. Hallenbeck, University of WashingtonA State Traff c Data Program PerspectiveJohn Rosen, Washington State Department of TransportationA Federal Traff c Data PerspectiveSteven Jessberger, Federal Highway AdministrationPrivate Traff c Data Services ProviderPeter Keen, Digital Traffic Systems, Inc.

2:00 p.m.–3:30 p.m., *Willow A*  **Traff c Monitoring Equipment Basics: Installation and Maintenance** Deborah A. Morgan, Maine Department of Transportation, *presiding* 

This is a companion session to Traffic Monitoring Fundamentals and will focus specifically on the basics of traffic monitoring equipment installation and maintenance.

 Washington State Short Duration Traff c Count Field Equipment and Procedures

 Doug Blake, Washington State Department of Transportation

 Permanent Traff c Counter and WIM Sites

 Jack Helton, Idaho Transportation Department

 Traff c Monitoring Equipment: Challenges, Lessons Learned, and Their Role with the Traff c Enforcement Community (P-NATMEC2010-0067)

 Lawrence Whiteside, Michigan Department of Transportation

 Developing Specif cations for Permanent Site Installation

 Howard Helkenn, Alaska Department of Transportation and Public Facilities

4:00 p.m.-5:30 p.m., Aspen

Monitoring Pedestrians and Bicyclists: Needs, Methods, and Technologies Jeannette Montufar, University of Manitoba, Canada, *presiding* 

This session provides several perspectives on emerging issues about pedestrian and bicycle monitoring. Despite a growing demand for a better understanding of pedestrian and bicycle traffic, there remain



Tuesday, June 22, 2010

important knowledge gaps about data collection and estimation practices. This session identifies these gaps, outlines efforts to implement bicycle and pedestrian monitoring programs, and describes technologies that can support these efforts.

 Knowledge g aps in Estimating Pedestrian Traff c Volumes
 Maryam Moshiri, University of Manitoba Transport Information Group
 Counts that Count: Implementing a Bicycle and Pedestrian Documentation Project
 Ian Macek, Washington State Department of Transportation
 The State of Colorado Bicycle and Pedestrian Project
 Elizabeth Stolz, Colorado Department of Transportation
 The National Bicycle and Pedestrian Document Project: Responding to the Need for Improved Data on Bicycling and Walking
 Jennifer Donlon, Alta Planning + Design
 A Computer-Vision System for Automated Pedestrian and Cyclist Data Collection
 Yegor Malinovskiy, University of Washington

4:00 p.m.–5:30 p.m., *Willow B* Integrating Planning and Operations-Based Traff c Data: Collect Once, Use Many Times Eileen Singleton, Baltimore Metropolitan Council, *presiding* 

The presentations in this session will focus on the interoperability of traffic data between traditional travel monitoring and operational (or Intelligent Transportation Systems) data resources and how to use all the traffic data to create visualizations.

 Planning and Operations Data Integration: State of the Art Tools

 Anita Vandervalk-Ostrander, Cambridge Systematics, Inc.

 Effective Ways for Transportation Planning to Develop Working Relationships

 with Intelligent Transportation Systems groups

 Doug Eberline, Arizona Department of Transportation

 Linking Data Mining to Travel Forecasting for Oregon DOT's Hours of Congestion Study

 Christopher Maciejewski, DKS Associates, Inc.

 Innovative Use of Count Data for Planning and Operational Models

 Stephen Perone, PTV America, Inc.

4:00 p.m.–5:30 p.m., *Willow A*  **The Mechanistic–Empirical Pavement Design guide (MEPDg)** Mark P. Gardner, Fugro Consultants, Inc., *presiding* 

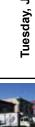
This session will review the traffic data input files required for the MEPDG software and show how Minnesota has developed a program that extracts data from a comprehensive database and analyzes the data, develops an input file for the MEPDG, and develops factors used for short-duration traffic count expansion. Also, alternative uses (safety, road use, bridge design, and regulatory compliance) of the data collected for the MEPDG will be discussed.

 PrepME for WIM Data Processing for MEPDg
 Michael M. Moravec, Federal Highway Administration
 Data Warehouse Integration of WIM and Vehicle Class Data; and Application Developments of MEPDg, Adjustment Factors, and Reporting
 Taek M. Kwon, University of Minnesota, Duluth
 Leveraging Truck Traff c Data from Mechanistic–Empirical Pavement Design to Support Other Transportation Engineering Decisions
 Jonathan D. Regehr, Montufar and Associates

Tuesday, June 22, 2010



5:30 p.m.-6:30 p.m., Cedar Highway Performance Monitoring System (HPMS) Listening Session David Winter, Federal Highway Administration, presiding This is an open session for the States to present their status and challenges on implementing the HPMS Reassessment 2010. If you did not sign up in advance to speak, you may sign up at the registration desk until noon Tuesday. All are welcome. **HPMS Reassessment—Challenges for Washington State** Pat Whittaker, Washington State Department of Transportation Wednesday, June 23 7:30 a.m.-9:00 a.m. Exhibitor Advisory Council (members only) Julie A. Miller, Transportation Research Board, presiding 8:30 a.m.-10:00 a.m., Aspen Safety Needs for Traff c Data Jack R. Stickel, Alaska Department of Transportation and Public Facilities, presiding The new safety tools and requirements are hungry for traffic data. This session examines state case studies and what the newly adopted Highway Safety Manual will be expecting. Likewise, advanced safety research projects provide a glimpse of traffic data needs, especially the capability for integrating large traffic, roadway, and crash data sets. Highway Safety Manual Traff c Data Requirements John C. Milton, Washington State Department of Transportation Traff c Data for the Safety Analyst Software at Washington State Department of Transportation Robert Scott Zeller, Washington State Department of Transportation SHRP 2: Integrating Large Traff c Data Sets to Enable Cutting-Edge Safety Research William A. Hyman and Charles Fay, Transportation Research Board **Bicycle–Bus Conf ict Area Study** Gregory R. Krykewycz, Delaware Valley Regional Planning Commission 8:30 a.m.-10:00 a.m., Willow B Sharing Data Through Warehouses and Clearinghouses Andrew P. Nichols, Rahall Transportation Institute, presiding This session will include several examples of states and regions maximizing the value of their data assets by sharing across administrative and jurisdictional boundaries. Presentations will highlight the challenges in creating the infrastructure that facilitates sharing of data as well as the ways in which additional information can be derived through sharing. Colorado's Statewide Traff c Data Warehouse, Data Sharing, and Role of the Traff c Data Committee in Creating Statewide Traff c Volume and Classif cation Database Elizabeth Stolz, Colorado Department of Transportation **Transportation Data Clearinghouse Regional Model** Robert Joseph Benz, Texas Transportation Institute Data Business Plans: The Road to Enhancing Your Traff c Data Program Anita Vandervalk-Ostrander, Cambridge Systematics, Inc. A Framework for a Multimodal Regional Data Archive Christopher M. Monsere, Portland State University LTPP Traff c Data—We Have A New Reality Deborah Walker, Federal Highway Administration



#### 8:30 a.m.–10:00 a.m., *Willow A* Implementing the MEPDg : A Practitioner's Perspective Michael M. Moravec, Federal Highway Administration, *presiding*

Implementation of the MEPDG presents challenges for traffic monitoring programs as they generate jurisdiction-specific data and coordinate monitoring programs with the guide's requirements. This session provides a practitioner's perspective on these issues through short presentations followed by an open-mike discussion.

Implementing MEPDg in Wisconsin Laura L. Fenley, Wisconsin Department of Transportation Implementing MEPDg in Florida Wiley Cunagin and Richard Lowell Reel, PBS&J Traff c Inputs for MEPDg : The North Carolina Experience Kent L. Taylor, North Carolina Department of Transportation Implementing MEPDg in Arkansas Kelvin C. P. Wang, University of Arkansas, Fayetteville

10:00 a.m.-4:00 p.m., *Grand Ballroom* Exhibit Hall Open

10:30 a.m.–noon, *Aspen*  **Traff c Data to Address Air Quality and Climate Change** Jack R. Stickel, Alaska Department of Transportation and Public Facilities, *presiding* 

Ongoing and new programs on air quality and climate change are resulting in performance measures on VMT and in models hungry for traffic data. This session highlights emerging programs to deal with climate change in one state, with models to help understand and predict impacts and potential new sources of emissions data.

What Are Potential Sources of Traff c Emissions Data?
Mark E. Hallenbeck, University of Washington
Climate Change Initiatives at Washington State Department of Transportation
Katy Taylor, Washington State Department of Transportation
Transportation Data Challenges for Modeling Climate Change Solutions
Mike Hoglund, Portland Metro
Integration of Traff c and Emissions Data
Adam Moore, Portland State University
Traff c Data Collection Programs for PM2.5 Nonattainment Areas
Jack R. Stickel, Alaska Department of Transportation and Public Facilities

10:30 a.m.–noon, *Willow A* Weigh-in-Motion: Equipment, Experiences, and Applications David L. Jones, Federal Highway Administration, *presiding* 

This session will review best practices from several states' points of view and also look at how some of the archived weigh-in-motion (WIM) data are being used.

Best Practices for the Installation of MSI Brass Linguini Piezo WIM Systems
Ken Lakey, Washington State Department of Transportation
Minnesota's WIM System, an Update
Benjamin Timerson, Minnesota Department of Transportation
Performance Measure for Monitoring and Improving WIM Devices
Robert Knox Abercrombie, Oak Ridge National Laboratory
Integration of WIM Data into Archived Data User Service
Karl Petty, Berkeley Transportation Systems
Dual-Purpose Bridge Health Monitoring and WIM System
Anne-Marie H. McDonnell, Connecticut Department of Transportation

Wednesday, June 23, 2010



Noon–1:30 p.m., *Grand Ballroom* 

10:30 a.m.-noon, Willow B

Bluetooth-Based Speed and Travel Time Data: Equipment, Evaluations, and Experiences Nikola Ivanov, University of Maryland, College Park, *presiding* 

Mobile Bluetooth-based devices offer the potential for collecting several different types of traffic data, most commonly travel times and origin–destination. This session will highlight several experiences using Bluetooth devices to collect traffic information.

<ul> <li>Bluetooth Traff c Monitoring: Technical Attributes and Application Potential Stanley E. Young, University of Maryland, College Park</li> <li>Development of Framework for Collecting Traff c Data Using Anonymous Wireless Address Matching</li> <li>Darryl Puckett, Texas Transportation Institute</li> <li>Fusion of Bluetooth Data and Existing Data Sources in Archived Data User Services to Determine and Report System Performance</li> <li>Karl Petty, Berkeley Transportation Systems</li> <li>Arterial Performance Measures Using Media Access Control (MAC) Readers: Portland Pilot Shaun Quayle, Kittelson and Associates, Inc.; Peter J.V. Koonce, City of Portland</li> <li>12:15 p.m.–1:45 p.m., Cedar</li> <li>Statewide Transportation Data and Information Systems Committee</li> <li>Pick up lunch in the Grand Ballroom and join this open meeting.</li> </ul>
<ul> <li>2:00 p.m.–3:30 p.m., Grand Ballroom</li> <li>Demonstrations of Bluetooth Technology and Applications Posters</li> <li>Ed Christopher, Federal Highway Administration, presiding</li> <li>Poster Session</li> <li>1) Portland Bluetooth MAC Reader Permanent Deployment Pilot Project</li> <li>Shaun Quayle, Kittelson and Associates, Inc.</li> <li>2) Fusing Bluetooth Data and ITS Data for Performance Measurement</li> <li>Karl Petty, Berkeley Transportation Systems</li> <li>3) Field Experiments on Bluetooth-Based Travel Time Data Collection</li> <li>Yinhai Wang, University of Washington</li> </ul>
<ul> <li>4) Bluetooth Basics Stanley E. Young, University of Maryland, College Park</li> <li>5) Framework for Collecting Traff c Data with Anonymous Wireless Address Matching Darryl Puckett, Texas Transportation Institute</li> <li>6) Bluetooth Travel Time Data Collection Kaveh Farokhi Sadabadi, University of Maryland, College Park</li> </ul>
2:00 p.m.–3:30 p.m. <i>, Aspen</i> Freight Data and Performance Measures Jonathan D. Regehr, Montufar and Associates, <i>presiding</i>
For public agencies, developing freight-specific measures of performance from publicly available data has been a challenge. This session presents ways in which existing traffic monitoring and fleet technologies can be leveraged to generate truck-specific measures of performance.

Developing Corridor-Level Truck Travel Time Estimates and Other Freight Performance Measures from Archived ITS Data Christopher M. Monsere, Portland State University



Techniques for Mining and Complementing Truck Traff c Data to Analyze Impacts of Congestion Nikki Wheeler, Portland State University

The Freight PM Pilot Project: How Collection of Additional Truck Counts Furthers Research and (Coupled with g PS) Provides Performance Measurement Information Dale Tabat, Washington State Department of Transportation Freight Data for System Performance Measures

Jeffrey Bradford Short, American Transportation Research Institute

2:00 p.m.–3:30 p.m., *Willow A* Data Quality Needs for Traveler Information Catherine C. McGhee, Virginia Transportation Research Council, *presiding* 

The boundaries between real-time traffic monitoring and planning-based traffic monitoring are becoming blurred as public agencies work toward providing more services and greater efficiency through shared resources. This session will include presentations on data quality issues related to real-time traveler information, with the expectation that when archived these data will be valuable for a variety of planning applications.

Assessing the Quality of Traff c Data J. D. Margulici, California Center for Innovative Transportation Statistical Issues Related to Evaluating the Quality of Traveler Information James Richardson, University of Virginia Section 1201: Requirements for Traveler Information Walt During, Federal Highway Administration

4:00 p.m.–5:30 p.m., *Willow A* Inductance Loop Detectors: Quality Control Methods and Techniques Kurt Brian Matias, New York State Department of Transportation, *presiding* 

Quality data from loop detectors is essential to the traffic monitoring community because inductance loops are one of the most widely used traffic sensors. Various methods and techniques to assure quality loop data will be presented in this session.

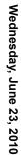
Loop Detector Data Quality Monitoring
 Kristin A. Tufte, Portland State University
 Affordable Loop Detector Simulator (LOOPSIM) for In-Laboratory Traff c Research and Training
 Yinhai Wang, University of Washington
 Dual Loop Data Correction at Microscopic Level
 Xiao-Yun Lu, University of California, Berkeley
 Using Advanced Loop Event Data Analyzer to Tune Up Dual-Loop Detectors

 for Improved Truck and Speed Data
 Runze Yu, University of Washington

4:00 p.m.–5:30 p.m., *Aspen* getting Creative with Collecting Truck Traff c Data Christopher M. Monsere, Portland State University, *presiding* 

In response to rising demand for truck traffic data, the presentations in this session feature creative methods for collecting and disseminating truck traffic data. Enhancing the usability of existing data sets and integrating new types of truck-related data have the potential to enhance truck traffic knowledge bases.

Online Freight Data Collection Effort in United States Amir Samimi, University of Illinois, Chicago Using g PS Data to Estimate Link Speed Wenjuan Zhao, University of Washington Estimation of Truck Travel Times and O–D Volumes from Regular WIM Signature Data Karl Petty, Berkeley Transportation Systems The Use of Private Sector Truck g PS Data by Public Organizations Edward McCormack, University of Washington





4:00 p.m.–5:30 p.m., *Willow B* Traff c Data for Tolling and VMT Fees Leslie N. Jacobson, Telvent, Inc., *presiding* 

This session will review some of the strategic infrastructure-use methods being employed to reduce congestion and will also look at innovative financing methods being used to pay for projects.

A Delicate Balance: generating Revenue and Managing Demand Tyler Patterson, Washington State Department of Transportation Monitoring High-Occupancy Toll (HOT) System Performance Using Traff c Data Cathy Liu, University of Washington Traff c Data and VMT Pricing Ginger D. Goodin, Texas Transportation Institute

#### Thursday, June 24

8:30 a.m.-10:00 a.m., Willow B

Use of Public–Private Sector Data: Challenges, Successes, and Opportunities James Pol, RITA, U.S. Department of Transportation, *presiding* 

This session will address the use of private sector transportation data (speed, volume, and incident) by public agencies. When archived, this blended data has the potential for use in numerous operational and planning applications. This session will cover potential uses of the data; show success stories, failures, data-use agreements; and also discuss what states should be wary of when pursuing these types of public–private partnerships.

University of Maryland Perspective Michael L. Pack, University of Maryland I-95 Corridor Coalition Perspective George Schoener, I-95 Corridor Coalition This is Not a Test ... : The I-95 Corridor Coalition's g roundbreaking Vehicle Probe Project and How It Is Helping in Performance Measurement Rick Schuman, INRIX Using Private Sector Speed Data in Congestion Monitoring and Performance Reporting

Shawn M. Turner, Texas Transportation Institute

8:30 a.m.–10:00 a.m., *Willow A* Emerging Technologies and Non-Intrusive Data Collection Equipment Dan Middleton, Texas Transportation Institute, *presiding* 

This session will describe the development, evaluation, and application of several different emerging and nonintrusive sensor technologies used to collect traffic data.

TPF-5(171)—Evaluation of Nonintrusive Traff c Detection Technologies: Phase III
 Erik Minge, SRF Consulting Group, Inc.
 Low-Cost, Minimally Intrusive, Light-Based Sensors for Vehicle Detection
 Gregory Raymond Miller, University of Washington
 Collecting and Monitoring Arterial Travel Times from Wireless Solar-Powered RFID Readers
 Jeffrey Wojtowicz, Rensselaer Polytechnic Institute
 Data Collection Technology Based on Taxi Floating Car Data
 Liyun Zhu, Beijing Transportation Research Center



#### 8:30 a.m.–10:00 a.m., *Aspen* **Applying Freight Data for Project Planning and Selection** Edward D. McCormack, University of Washington, *presiding*

This session will showcase how freight and trucking data are being incorporated into project planning and selection, presented from the data customer's perspective. Tools for data visualization and web-based dissemination allow for these knowledge bases to be more effectively communicated with data users.

Conceptual Framework and Trucking Application to Estimate Impact of Congestion on Freight David Lynn Schrank, Texas Transportation Institute Use of Truck Counts for Travel-Demand Model Development at Puget Sound Regional Council Alon Bassok, Puget Sound Regional Council

10:30 a.m.–noon, *Willow* Closing Session Shawn M. Turner, Texas Transportation Institute, *presiding* 

**Impacts of Transportation Technologies on Traff c Data Programs** Robert L. Bertini, RITA, U.S. Department of Transportation

Looking Ahead: The Federal Highway Administration—Proponent of Traff c Data Community Anthony Furst, Federal Highway Administration

**Themes from NATMEC 2010 and Challenges for Traff c Data Community** Elizabeth Stolz, Colorado Department of Transportation

12:30 p.m.–3:00 p.m., *Cedar* NATMEC Task Force Debrief ng (members only)







Thursday, June 24, 2010



# **ExHIBITS**

#### **Exhibitor Advisory Council**

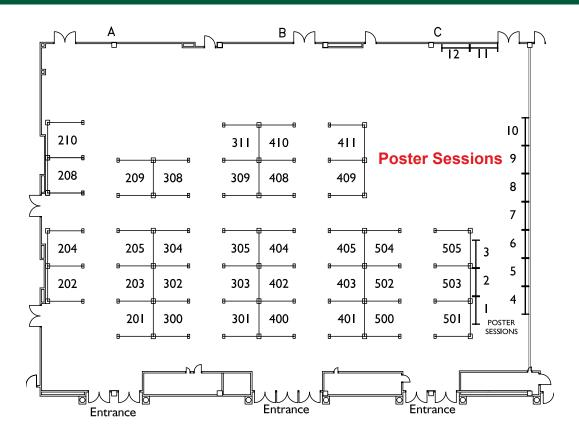
NATMEC established an Exhibitor Advisory Council (EAC) in 2006. The purpose of EAC is to provide advice and guidance to TRB and the Program Committee on the traffic monitoring industry as it relates to the products and services for the collection, management, and use of monitored traffic data in all applications.

If you are interested in learning more about the EAC or would like to become a member, contact one of the following current members:

 L. J. Wilkinson, Chaparral Systems Corporation, Booth 204
 Ronald White, North American Operations, Electronique Controle Mesure (ECM), Booth 301
 Steven Perone, PTV America, Inc., Booth 400
 Shawn M. Turner, Texas Transportation Institute (TTI), Ex Officio
 Renata M. Haberkam, The Traff c g roup, Booth 308
 Daniel Gossack, TimeMark, Inc., Booth 202

Julie A. Miller, Staff Thomas M. Palmerlee, Staff

# **ExHIBIT HALL FLOOR PLAN**



#### **Exhibit Hall Hours**

Monday, June 21, 5:30 p.m.–7:00 p.m. (Opening Reception) Tuesday, June 22, 10:00 a.m.–4:00 p.m. Wednesday, June 23, 10:00 a.m.–4:00 p.m.

# **EXHIBITOR PRESENTATIONS AND DESCRIPTIONS**

#### Booth 304 CA Traff c Ltd

Susan Preston Griffin Lane Aylesbury, U.K. HP19 8BP Phone: 44-1296-333499; Fax 44-1296-333498 sp@c-a.co.uk

Forming part of the HS Roads Technology Division, CA Traffic provides a wide range of high-quality traffic monitoring products and software. The company is dedicated to product development, most recently with the addition of the Black Cat Outstation, unique Evolution ANPR technology, and Journey Time System.

#### Booth 203 CASE global Technologies

es CASE

E DIAMOND

Kathy Appleby 18 Morgan, 200A Irvine, California 92618 Phone: 949-268-1865; Fax: 949-268-1873 kappleby@casesystemsinc.com

## Booth 204

Chaparral Systems Corp.

L. J. Wilkinson 369 Montezuma Ave PMB 746 Santa Fe, New Mexico 87501 Phone: 505-438-7353 LJ@chapsys.com

Chaparral Systems Corporation specializes in the development and implementation of its flagship traffic data processing system, TRADAS. With TRADAS installed in its customer base, Chaparral strives to maintain a significant lead in both software technology and traffic data processing requirements.

#### Booth 409 Diamond Traff c Products

Kelly Taylor 76433 Alder Street P.O. Box 1455 Oakridge, Oregon 97463 Phone: 541-782-3903; Fax: 541-782-2053 kelly@diamondtraffic.com

As a leading supplier for traffic data recording equipment, Diamond



Traffic Products has been designing, manufacturing, and selling equipment for the industry for more than 30 years. We are committed to providing value to customers through quality products and services that are proven and reliable.

#### Booth 410



#### Digital Traff c Systems, Inc. David Newman

8401-A Jefferson, NE Albuquerque, New Mexico 87113 Phone: 804-833-6767; Fax: 505-881-4483 David.Newman@dtsits.com

Agencies and engineering firms across the country depend on high-quality traffic data from industry leader DTS. We combine nationally recognized transportation management experts with best-of-breed technical solutions to achieve your goals and exceed your expectations. www.dtsits.com

#### Booth 301 ECM Inc.

Ron White 464 Commercial Drive Buda, Texas 78610 Phone: 512 295-9752; Fax: 512 295-9753 info@ecmusa.com

ECM Inc. is a worldwide company that manufactures and supplies traffic data collection equipment, specializing in weigh-in-motion systems, sensor technologies, and systems integration that include data collection, stand-alone (virtual) truck weight enforcement, rollover warning, and over-height protection systems. ECM offices, located in the United States, France, and South Korea (plus numerous distributors), work together to provide customers with expert and timely technical support.

#### Booth 311 Eco-Counter

Jean-Francois Rheault 4270 St-Laurent, Suite 202 Montreal, Quebec H2W 1Z3 Phone: 866-518-4404 jfr@eco-counter.com Eco-Counter provides cutting-edge technologies to count pedestrians and cyclists traffic. With experience in more than 30 countries and a research and development service exclusively oriented to nonmotorized traffic, we provide a complete range of sensors to monitor active transportation. The Eco-Visio software allows you to create custom reports in a few clicks.

# Booth 404 EconoLite

Jenni Edgar 3360 E. La Palma Avenue Anaheim, California 92806 Phone: 714-630-3700; Fax: 714-630-6349 jedgar@econolite.com

Econolite has been an innovator of transportation management solutions such as advanced traffic controllers (NEMA and ATC/2070); Aries®, icons®, Centracs®, and PYRAMIDS® traffic management systems; Autoscope® video vehicle-detection systems; arterial system masters; vehicle and pedestrian signals; traffic control cabinets; traffic data collection; network security solutions; and a full line of transportation maintenance services.

#### Booth 408 Federal Sign

FEDERAL SIGNAL

#### Federal Signal Technologies

Brian Shockley 804 Innovation Drive Knoxville, Tennessee 37932 Phone: 865-382-3368 bshockley@federalsignal.com

Federal Signal Technologies Group (NYSE: FSS) is a world leader of traffic data collection technology. Technologies include automated license plate recognition, RFID, and Idris vehicle classification.

#### Booth 502 FHWA Off ce of Highway Policy Information

David Jones 1200 New Jersey Avenue, SE Washington, D.C. 20590 Phone: 202-366-5053; Fax: 202-366-3297 djones@dot.gov



In addition to developing policy and implementing standards, the FHWA Policy Information Office collects, analyzes, and distributes highwayrelated information and statistics from federal, state, and local sources as it champions improved quality practices in data programs. Publications are available for your review, providing you with useful information for further research and planning activities.

#### Booth 309 g lobal Traff c Technologies

Larry Yee 7800 Third Street North, Bldg. 100 St. Paul, Minnesota 55128-5441 Phone: 651-789-7330; Fax: 651-789-7334 larry.yee@gtt.com

The Canoga™ Traffic Sensing System from GTT delivers precise, real-time traffic data, allowing you to monitor individual vehicle speeds and lengths, mean speed, count and occupancy, and speed and length-providing accurate and reliable data for effective traffic management and planning.

#### Booth 300 **Image Sensing Systems Canada** Zahra Safa



150 Bridgeland Avenue, Suite 204 Toronto, Ontario M6A 1Z5 Phone: 416-785-9248; Fax: 416-785-9248 zsafa@imagesensingca.com

ISS, Inc., is the world leader in nonintrusive traffic detection, with nearly 100,000 units sold worldwide. Brand solutions include Autoscope® video and RTMS® radar sensor. The RTMS G4 is the only advanced radar sensor to combine 12-lane, all-weather detection, Zero-Setback, low wattage, NTCIP, communication options, power management, and a built-in IP video camera.

#### Booth 403 **International Road Dvnamics Inc.**



Donna Bergan 702 43rd Street East Saskatoon, Saskatchewan S7K 3T9 Phone: 306-653-6600; Fax: 306-242-5599 donna.bergan@irdinc.com

IRD is a highway traffic management products and systems technology company operating in the ITS industry. Experts in advanced technologies detect and weigh vehicles at highway speeds; integrate these and other complementary ITS technologies into systems designed to solve traffic problems; and supply customdesigned systems.

### Booth 302 JAMAR Technologies, Inc.

Holly Martin

1500 Industry Road, Suite C Hatfield, Pennsylvania 19440 Phone: 215-361-2244; Fax: 215-361-2267 holly@jamartech.com

JAMAR Technologies has been serving the transportation industry for more than 35 years. We are a manufacturer and supplier of automatic traffic counter-classifiers, W.I.M equipment, intersection turning movement boards, distance measuring instruments, and Windows software for all our products. Our company is committed to providing all the equipment, accessories, and services our customers require.

#### Booth 401

KISTLER Kistler Instrument Corp.

Chris Smyth 75 John Glenn Drive Amherst, New York 14228 Phone: 716-691-5100; Fax: 716-691-5226 chris.smyth@kistler.com

Kistler's core competence is the development, production, and use of sensors for measuring pressure, force, torque, and acceleration. For vehicle weigh-in-motion, Kistler offers the Lineas sensor with Quartz Technology. The sensor operates on the piezoelectric effect and provides maintenance-free operation for a variety of weigh-in-motion applications.

#### Booth 201 Measurement Specialties Inc.

measurement

Donald Halvorsen 1000 Lucas Way, Suite 2010 Hampton, Virginia 23666 Phone: 757-766-4405; Fax: 757-766-4297 don.halvorsen@meas-spec.com **Measurement Specialties** manufactures the Roadtrax BL piezoelectric axle sensors. These sensors are used for WIM, counts, and classification as well as for speed and red-light camera triggers. The BL has a proven track record, with installations in all 50 states as well as 60 foreign countries.

#### Booth 208 MetroCount USA, Inc.



Vernon Bastian 18200 Georgia Avenue, Suite J Olney, Maryland 20832 Phone: 800-576-5692; Fax: 866-440-8407 vbastian@metrocount.com

MetroCount is the world leader in traffic monitoring equipment and software. With clients in more than 80 countries, MetroCount's very popular 5600 and 5700 Classifiers, our all-new 5805 loop counter, and our sophisticated Traffic Executive software, give traffic and municipal engineers unmatched versatility with invaluable road statistics for all road projects.

#### Booth 402 **Miovision Technologies**

#### miovisiOn

Nathan Rayner 120 Otonabee Drive Kitchener, Ontario N2C1L6 Phone: 519-513-2407, ext. 219; Fax: 866-413-2928 nrayner@miovision.com

Miovision Technologies is the worldwide leader in video traffic data collection. With hundreds of clients among municipalities, DOTs, engineering firms, and data collection firms, our flagship platform for Automating Turning Movements is the only system available with a 95% accuracy rate and full suite of vehicle classifications and pedestrian options.

#### Booth 305 MS<sub>2</sub>



Lev Wood 3815 Plaza Drive Ann Arbor, Michigan 48108 Phone: 734-995-0200 clw@ms2soft.com

MS2 specializes in the design and hosting of web-based transportation data management systems. Our

clients are public-sector traffic engineers and transportation planners from agencies throughout North America.

#### Booth 501 PEEK **Peek Traff c Corporation**

Vance Williams 2906 Corporate Way Palmetto, Florida 34221 Phone: 941-809-6670: Fax: 941-845-1504 vance.williams@peektraffic.com

Devices and software are used to count, classify, and weigh vehicles and traffic. Included are automated data recorder devices, weigh-in-motion units, AxleLight sensor, and data recording and processing software.

#### Booth 400 **PTV America**, Inc.



Joev Pless 9755 SW Barnes Road, Suite 550 Portland, Oregon 97225 Phone: 503-297-2556; Fax: 503-297-2230 jpless@ptvamerica.com

PTV America is the North American distributor and developer of the PTV Vision software suite, including VISSIM, VISUM, TRAFFIX, TrafficCountManagement, and TrafficPlatform. We support PTV Vision products through exceptional technical support, training, and highly gualified transportation professionals. PTV America is a multidisciplinary transportation and transit engineering. planning, research, and software development company.

#### Booth 500 **Sensys Networks**

#### GSENSYS

Susan Katz 2560 9th Street Berkeley, California 94710 Phone: 510-847-7292 susan@sensysnetworks.com Wireless Vehicle Detection Systems

#### Booth 303



Sheila Knowles 2911 Westfield Road Gulf Breeze, Florida 32563 Phone: 800-786-3374; Fax: 850-934-0373 sknowles@southerntrafficservices.com Traffic Engineering; Data Collection; Installation; and Maintenance of Permanent Traffic Monitoring Systems

#### Booth 205

**TDC Systems** Mark Phillips 30 Lynx Crescent Weston Industrial Estate Weston-Super-Mare BS24 9BP Great Britain Phone: +44-1934644299; Fax: +44-1934644255

#### Booth 308 The Traff c g roup, Inc. Renata Haberkam

9900 Franklin Square Drive, Suite H Baltimore, Maryland 21236 Phone: 410-931-6600; Fax: 410-931-6601 RHaberkam@trafficgroup.com

The Traffic Group provides traffic engineering and transportation planning services to both the private and public sectors under three major disciplines: traffic engineering and transportation planning; traffic engineering graphics and design: and traffic data collection. The firm operates one of the largest data collection departments in the country and collects more than 20,000 traffic counts annually, nationwide.

#### Booth 202

#### **TimeMark Incorporated**

Daniel Gossack P.O. Box 12947 Salem, Oregon 97309 Phone: 503-363-2012; Fax: 916-772-4706 danielg@timemarkinc.com

TimeMark has been a technologically leading manufacturer of portable traffic data collection devices since 1992. The NT series counters have USB download, GPS interface, and air switch strength features. The VIAS software completes the processing with an unmatched vehicle algorithm and multiple output options.

#### Booth 209 Transmetric America Inc.

Karin Lin 8613 Cross Park Drive Austin, Texas 78754 Phone: 512-977-1822; Fax: 512-973-9565 accounts@transmetric.com Transmetric Traffic Server 5 is the latest release of the world's most comprehensive web-based traffic data management platform. This enterprise-level system provides comprehensive business solutions for managing permanent devices, counter scheduling, WIM systems, cameras, GIS, and much more, attracting large agency users such as Texas DOT and many others.

# Booth 505



TIMEMARK.

transmetric

## **Advanced Traff c Products**

Mike Singson 909 SE Everett Mall Way, Ste B-280 Everett, Washington 98208 Phone: 425-347-6208; Fax: 425-347-6308 advancedtraffic@advancedtraffic.com

Advanced Traffic Products is an authorized dealer of traffic detection, monitoring, and reporting equipment for Wavetronix, GTT (Opticom and Canoga Systems), and TrafficCast (Bluetooth-based travel times). ATP has provided innovative products and ITS solutions for 17 years, including ITS integrated platforms that will serve well into the future.

#### TRANSPORTATION RESEARCH BOARD

OF THE NATIONAL ACADEMIES

The Transportation Research Board is one of six major divisions of the National Research Council, which serves as an independent adviser to the federal government and others on scientific and technical questions of national importance. The National Research Council is jointly administered by the National Academy of Sciences, the National Academy of Engineering, and the Institute of Medicine. The mission of the Transportation Research Board is to provide leadership in transportation innovation and progress through research and information exchange, conducted within a setting that is objective, interdisciplinary, and multimodal. The Board's varied activities annually engage about 7,000 engineers, scientists, and other transportation researchers and practitioners from the public and private sectors and academia, all of whom contribute their expertise in the public interest. The program is supported by state transportation departments, federal agencies including the component administrations of the U.S. Department of Transportation, and other organizations and individuals interested in the development of transportation. www.TRB.org

# THE NATIONAL ACADEMIES<sup>TM</sup> Advisers to the Nation on Science, Engineering, and Medicine

The nation turns to the National Academies-National Academy of Sciences, National Academy of Engineering, Institute of Medicine, and National Research Councilfor independent, objective advice on issues that affect people's lives worldwide. www.national-academies.org

TRANSPORTATION RESEARCH BOARD OF THE NATIONAL ACADEMIES 500 Fifth Street, NW Washington, DC 20001 www.TRB.org