Environmental Information Management and Decision Support System Implementation Handbook — Appendixes B through F

Prepared for:

National Cooperative Highway Research Program
Transportation Research Board
of the National Academies

Submitted by:

Booz Allen Hamilton, Inc. McLean, Virginia

Michael Baker Jr., Inc. Coraopolis, Pennsylvania

ACKNOWLEDGMENT

This work was sponsored by the American Association of State Highway and Transportation Officials (AASHTO), in cooperation with the Federal Highway Administration, and was conducted in the National Cooperative Highway Research Program (NCHRP), which is administered by the Transportation Research Board (TRB) of the National Academies.

DISCLAIMER

The opinion and conclusions expressed or implied in the report are those of the research agency. They are not necessarily those of the TRB, the National Research Council, AASHTO, or the U.S. Government.

This report has not been edited by TRB.

CONTENTS

APPENDIX B. SURVEY RESULTS	B-1
APPENDIX C. USE CASES	C-1
APPENDIX D. BEST PRACTICES	D-1
APPENDIX E. LAWS AND REGULATIONS	E-1
APPENDIX F. DEFINITIONS OF ENTITIES	F-1

Appendix B: Survey Results

Survey Response

On January 6, 2001, Booz·Allen mailed surveys to states and MPOs. The State surveys were distributed to American Association of State Highway and Transportation Officials (AASHTO) member states and selected affiliate organizations. The MPO survey was distributed to the Association of Metropolitan Planning Organizations (AMPO) mailing list. The state survey is included in Section B.2, and the MPO survey is included in Section B.3.

The due date for the surveys was February 14th, although submissions received following that date were accepted as well. Several organizations still wish to provide feedback that will be accepted for Phase II of this project. The surveys received back in time for this interim report were:

Distributed Received Comments Some states provided multiple responses to either individual sections of the survey or multiple copies of the survey. In order to ensure that all organizations were given the same weighting, in **States** 75 27 these instances, the multiple submissions were combined where possible or not entered. Four provinces of Canada submitted surveys; these were each treated as states. **MPOs** 613 53 The Port Authority of New York and New Jersey Illinois Toll Agency also submitted surveys and were counted as states. The former Director of the Pennsylvania Bureau of Environmental Total 688 80 Quality submitted a survey and was counted as a state.

Table 0-1: Summary of Survey Response

Where possible, survey results have been displayed as a total, and as a reflection of state vs. MPO responses.

This Appendix is a preliminary analysis in support of the development of the general concept of operations. During Phase II, this data will be analyzed in more depth in order to prioritize requirements and define alternative implementation options.

State Name	Notes
Alaska	
Arizona	
California	
Canada	Saskatchewan
Canada	New Brunswick
Canada	Quebec
Canada	Director, New Foundland & Labrador
Hawaii	
Illinois	
Kansas	
Kentucky	
Maine	
Massachusetts	
Michigan	
Minnesota	
Missouri	
Nebraska	
Oklahoma	
Other	New York/New Jersey Port Authority
Other	Former Director of PA Bureau of Env. Quality
Other	Illinois Tollway
Pennsylvania	
South Carolina	

Table 0-2: States Responding to Survey

State Name	Notes
Utah	
Washington	
West Virginia	
Wyoming	

Table 0-3: MPOs Responding to Survey

MPO	State	
Anderson Area Trans. Study	South Carolina	
Ass'n of Central Ok Gov'ts	Oklahoma	
Augusta	Georgia	
Baltimore Regional Trans Board	Maryland	
Bannock Planning Organization	Idaho	
Baton Rouge	Louisiana	
Biloxi/Gulfport & Pascagoula	Mississippi	
Brownsville MPO	Texas	
Bryan/College Station MPO	Texas	
Calhoun Area MPO	Alabama	
Capital Area (Raleigh)	North Carolina	
Central Conn. Regional Planning Agency	Connecticut	
Charlotte County Admin Center	Florida	
Charlotte County Admin Center	Florida	
Charlotte County Punta Gorda	Florida	
Community Planning Association of Southwest Idaho	Idaho	
Corpus Christi	Texas	
Dover/Kent County	Delaware	
Environmental Project Coordination Manager	Illinois	
Fargo-Moorhead Metro Council of Gov'ts	North Dakota	
Gadsden/Etowah	Alabama	
Hampton Roads	Virginia	
Harrisburg	Pennsylvania	
High Pint	North Carolina	
Indianapolis	Indiana	
Jackson	Mississippi	
Jackson Urban Area MPO	Tennessee	
Killeen-Temple	Texas	
Kyova Interstate Planning Commission	West Virginia	
Las Cruces	New Mexico	
Madison County Council of Gov'ts	Indiana	
Maricopa Association of Governments	Arizona	

Metro. Transp. Commission (San Francisco Bay Area)	California
Metroplan Central	Arkansas
Miami Urbanized Area	Florida
Northeastern Indiana Regional Coord.	Indiana
Orlando Urbanized Area	Florida
Panama City, Fort Walton Beach, Pensacola	Florida
Puget Sound Regional Council	Washington
Rapid City Area	South Dakota
RI Statewide Planning Program	Rhode Island
Sarasota/Manatee	Florida
Semcog	Michigan
So California Association of Govt's.	California
So. California Association of Governments (SCAG)	California
St Cloud	Minnesota
Thurston Regional Planning Council	Washington
Wasatch Front Regional Council	Utah
West Memphis MPO	Arkansas
Wichita, Kansas	Kansas
Wichita/Sedgwick County	Kansas
Wilmington Are Planning	Delaware
York County	Pennsylvania

General Analysis Features

Many of the results for the survey have been displayed in table format. In order to assist in identifying key data trends, the tables display values as follows:

Value ≥ 50% 26% - 49% ≤ 25%

EIM&DSS Characteristics Findings

Please rate on a scale of 1 to 5 how important it is for an EIM&DSS to have each of the following characteristics. If you do not have an opinion, please leave blank (Part 1, Question 1).

Average Scores

The following two charts display the average scores for each question in Part 1, Question 1. These average values were calculated for each question in two ways:

No zeros

A blank survey entry for a question counts as a zero. However, a zero cannot be read to mean unimportant, since that is what "1" was for; it can also mean that a user did not have enough information to rate the question. Averages in this category were calculated to show only the average value of people who actually entered a value for this entry.

Zeros included

To show the effect of non-entries on average values, averages in this category were calculated to show the overall average value for this question.

Example

50 surveys were entered

27 people entered a value for question XXX

Of those 27:

3 entered 1

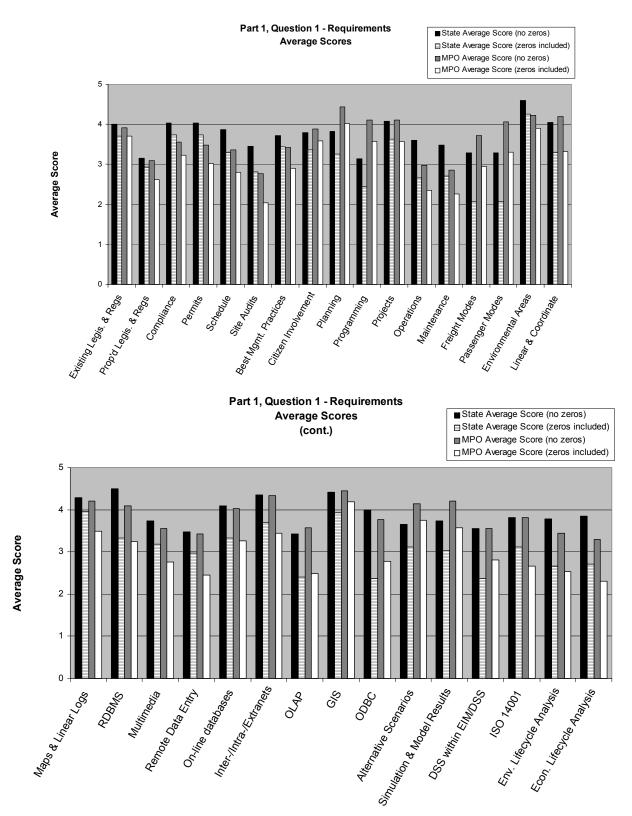
9 entered 2

8 entered 3

6 entered 4

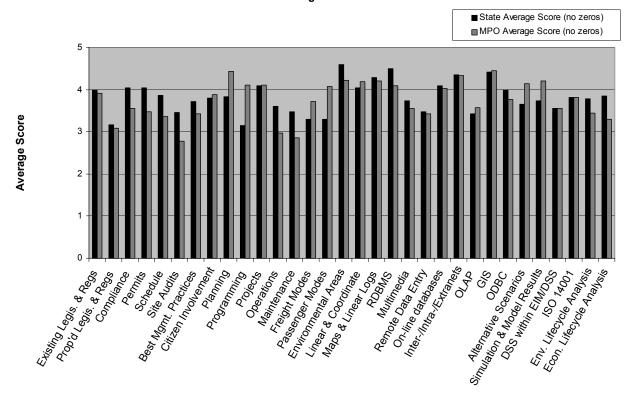
1 entered 5

No zeros average = 2.74 - (1x3) + (2x9) + (3x8) + (4x6) + (5x1)/27Zeros included = 1.48 - (1x3) + (2x9) + (3x8) + (4x6) + (5x1)/50



In general, when providing a value, States and MPOs tended to agree on the importance of the listed characteristic to the ultimate EIM&DSS. Both put high emphasis on projects, GIS, Internet/Intranet/Extranet availability, all major environmental areas, and RDBMSs. Lower emphasis was placed on remote data entry, proposed legislation and regulations, and OLAP. States tended to put more emphasis on the applicability of the system to operations and maintenance than did MPOs, while the MPOs tended to value Planning and Programming more than the States.

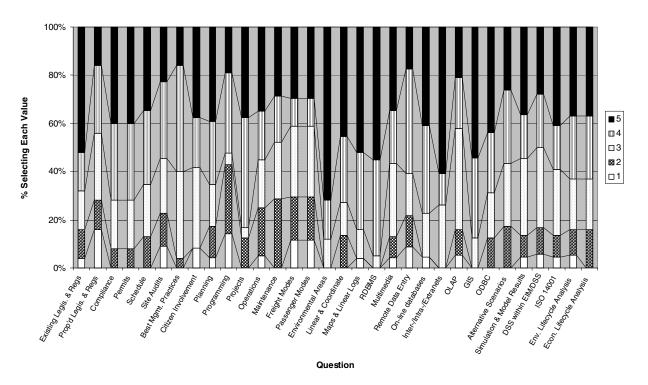
Part 1, Question 1 - Requirements Average Scores



State Breakdowns

The following chart provides a detailed breakdown of the weight States gave to each question when answering. Each bar displays the relative number of respondents that selected 1, 2, 3, 4, or 5 when answering each question.

Part 1, Question 1 State



When States entered a value for a characteristic, it tended to be a higher one. Relatively few 1s and 2s were entered for any characteristic. Some items stand out as extremely important to the State survey respondents:

- Projects
- Environmental Areas
- Maps and Linear Logs
- RDBMSs
- GIS.

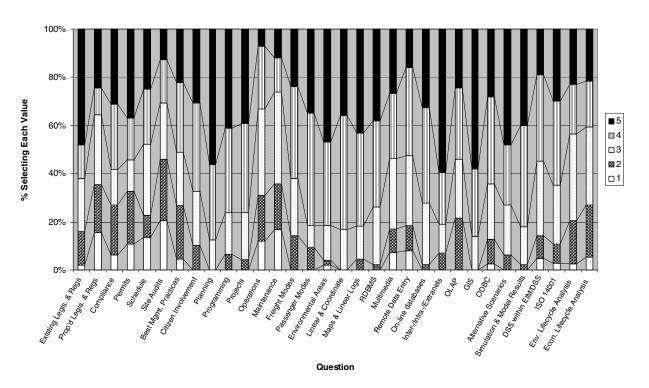
Items that were not rated extremely important by the States include:

- Proposed legislation and regulations
- Freight modes
- Passenger modes.

MPO Breakdowns

The following chart provides a detailed breakdown of the weight States gave to each question when answering. Each bar displays the relative number of respondents that selected 1, 2, 3, 4, or 5 when answering each question.

Part 1, Question 1 MPO



When MPOs entered values for characteristics, they tended to be high, but not as high as the States' values. MPOs entered more 1s and 2s for characteristics. Some items stand out as extremely important to the MPO survey respondents:

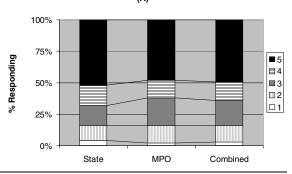
- Planning
- Passenger modes
- Environmental areas
- Linear and Coordinate
- Maps & Linear logs
- Internet/Intranet/Extranet Availability
- GIS.

Items that were not rated extremely important by the MPOs include:

- Proposed legislation and regulations
- Site Audits
- Operations
- Maintenance
- Economic Lifecycle analysis.

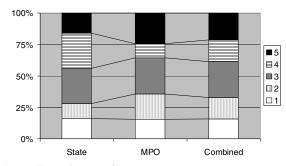
Individual Question Breakdowns
Displays existing environmental legislation and regulations (p1_q1_a)

Existing Legis. & Regs. (A)



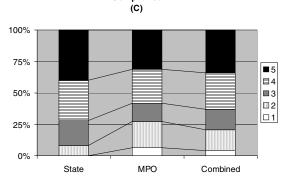
Displays information on proposed or projected environmental legislation & regulations (p1_q1_b)

Prop'd Legis. & Regs. (B)



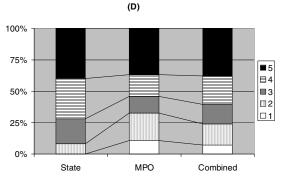
Displays information on environmental compliance (p1_q1_c)

Compliance

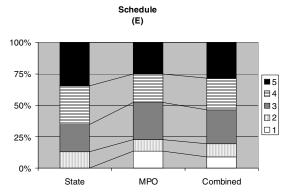


Displays information on permit requirements (p1_q1_d)

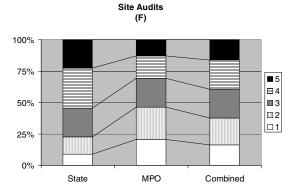
Permits



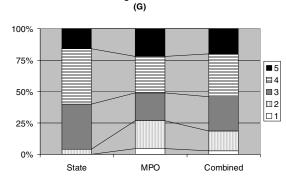
Displays information on schedule and progress in obtaining permits (p1_q1_e)



Displays information regarding site audits (p1_q1_f)

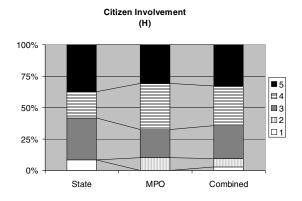


Displays information on best management practices (p1 q1 g)

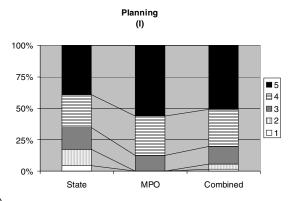


Best Mgmt. Practices

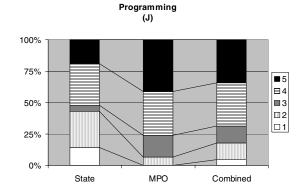
Displays information regarding citizen involvement including correspondence, comments on plans, and results of public hearings (p1 q1 h)



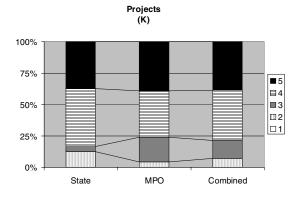
Applicable to planning (p1_q1_i)



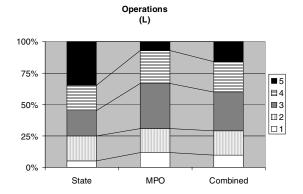
Applicable to programming (p1_q1_j)



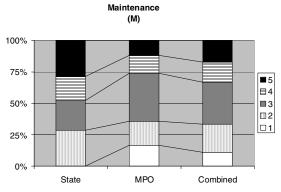
Applicable to projects (p1 q1 k)



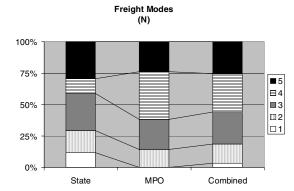
Applicable to operations (p1_q1_l)



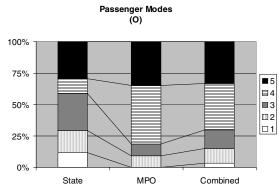
Applicable to maintenance (p1_q1_m)



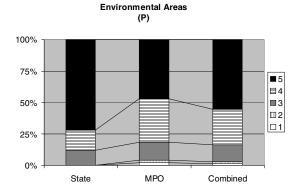
Addresses all freight modes (p1_q1_n)



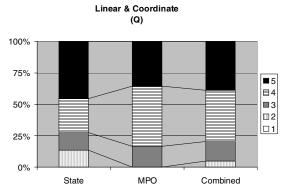
Addresses all passenger modes (p1 q1 o)



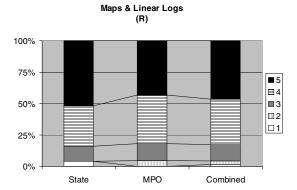
Addresses all major environmental areas (p1_q1_p)



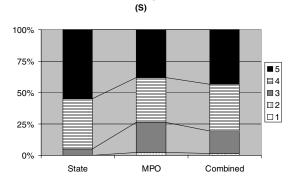
Supports linear (e.g., milepoint) and coordinate location referencing and conversion (p1_q1_q)



Supports display of environmental information in maps and linear logs (p1_q1_r)

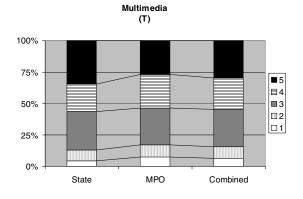


Uses relational database management system or object/relational database (p1 q1 s)

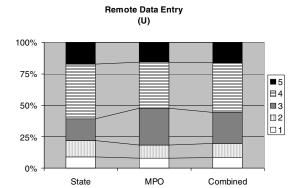


RDBMS

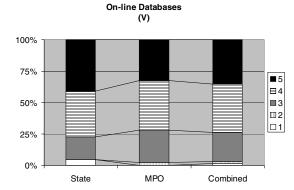
Permits the storage and retrieval of multimedia information (p1_q1_t)



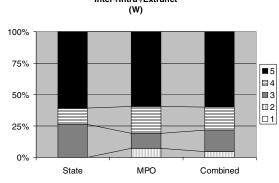
Supports remote data entry using a variety of technologies (p1_q1_u)



Supports connections with on-line databases (p1_q1_v)

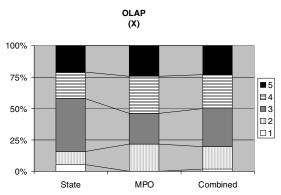


Supports use over the internet/intranets/extranets (p1 q1 w)

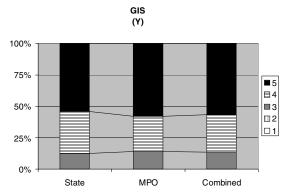


Inter-/Intra-/Extranet

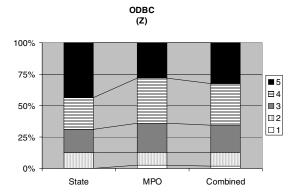
Supports on-line analytic processing (p1_q1_x)



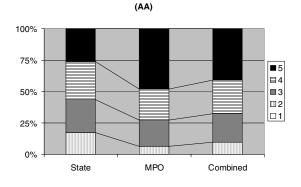
Capable of displaying information thematically in a GIS (p1_q1_y)



Uses Open Database Connectivity (ODBC) for information data transfer between relational data bases (p1_q1_z)



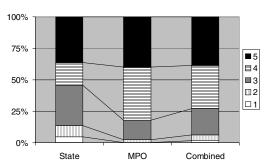
Permits storage of alternative transportation and environmental simulation and decision support scenarios (p1 q1 aa)



Alternative Scenarios

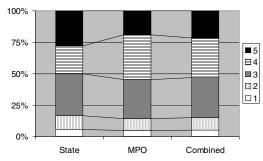
Permits the storage of final and intermediate results obtained from other simulation and decision support and supports linking environmental impact analysis models or impact matrices to results (p1_q1_bb)

Simulation & Model Results (BB)



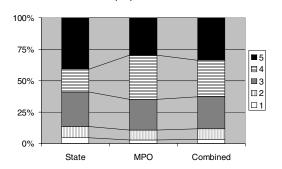
Allows the development of decision support or simulation modules/objects directly within the EIM&DSS (p1 q1 cc)

DSS within EIM/DSS (CC)



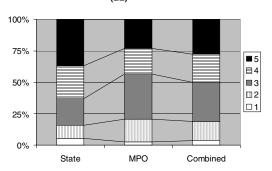
Satisfies the requirements of the ISO 14001 standard (p1 q1 dd)

ISO 14001 (DD)



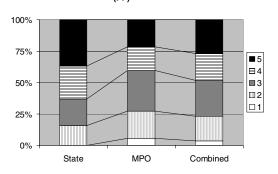
Supports environmental lifecycle analysis (p1_q1_ee)

Env. Lifecycle Analysis (EE)



Supports economic lifecycle analysis (p1_q1_ff)

Econ. Lifecycle Analysis (FF)



<u>Place a check in those cells where you anticipate current and future information and decision support system</u> (Part 1, Question 2). The following charts depict the percentage of respondents who indicated a current or future information or decision support need for each environmental, social, and economic area. The first chart shows the combined value placed by the States and MPOs, the second chart shows the States' responses, and the third chard shows the MPOs' responses.

Overall, information needs were indicated more than decision support needs. High priority items included all Air Quality categories, economic growth, and land use. States tended to emphasize information needs, while MPOs had a less clear cut distinction between Information and Decision Support needs and tended to emphasize the categories more.

Combined

Environmental, Social, Current Environmental Assessment Future Environmental Assessment						
and Economic Area	Needs		N	eeds		
	Information	Decision Support	Information	Decision Support		
Air Quality	75%	71%	73%	68%		
Water Quality	51%	38%	54%	44%		
Noise	51%	40%	60%	53%		
Hazardous Waste	45%	31%	50%	36%		
Solid Waste	40%	26%	40%	28%		
Wildlife	53%	34%	55%	44%		
Vegetation	45%	25%	46%	36%		
Wetland	61%	53%	59%	54%		
Parkland	53%	34%	58%	41%		
Environmental Justice	81%	65%	74%	63%		
Community Cohesion	49%	33%	60%	44%		
Aesthetics	43%	24%	45%	29%		
Urban Design	55%	29%	56%	36%		
Accessibility	70%	55%	64%	51%		
Mobility	70%	56%	65%	54%		
Economic Growth	74%	55%	70%	55%		
Residential Relocation	55%	31%	50%	30%		
Business Relocation	46%	26%	43%	28%		
Land Use	80%	69%	76%	68%		
Historic/Archeological	63%	48%	58%	43%		
Marine/Fisheries	30%	18%	34%	23%		
Stormwater/Drainage	59%	44%	54%	44%		
Civil Rights	50%	29%	50%	29%		
Abutter/Landowner	40%	18%	36%	21%		

State (Part 1, Question 2)

Environmental, Social, Current Environmental Assessment Future Environmental Assessment						
and Economic Area	Needs		N	eeds		
	Information	Decision Support	Information	Decision Support		
Air Quality	67%	67%	74%	70%		
Water Quality	63%	44%	63%	56%		
Noise	74%	67%	74%	67%		
Hazardous Waste	74%	48%	74%	56%		
Solid Waste	59%	41%	63%	44%		
Wildlife	70%	44%	74%	59%		
Vegetation	63%	30%	70%	48%		
Wetland	59%	63%	67%	67%		
Parkland	56%	41%	63%	48%		
Environmental Justice	74%	48%	70%	48%		
Community Cohesion	56%	33%	59%	44%		
Aesthetics	52%	37%	56%	44%		
Urban Design	56%	33%	59%	41%		
Accessibility	52%	41%	52%	41%		
Mobility	56%	48%	59%	52%		
Economic Growth	67%	52%	74%	59%		
Residential Relocation	59%	33%	59%	37%		
Business Relocation	56%	30%	56%	37%		
Land Use	74%	63%	70%	63%		
Historic/Archeological	70%	63%	67%	56%		
Marine/Fisheries	44%	19%	44%	26%		
Stormwater/Drainage	59%	56%	56%	59%		
Civil Rights	48%	26%	48%	22%		
Abutter/Landowner	52%	19%	48%	19%		

MPO (Part 1, Question 2)

Environmental, Social, Current Environmental Assessment Future Environmental Assessment							
and Economic Area	Needs		N	eeds			
	Information	Decision Support	Information	Decision Support			
Air Quality	79%	74%	72%	66%			
Water Quality	45%	34%	49%	38%			
Noise	40%	26%	53%	45%			
Hazardous Waste	30%	23%	38%	26%			
Solid Waste	30%	19%	28%	19%			
Wildlife	43%	28%	45%	36%			
Vegetation	36%	23%	34%	30%			
Wetland	62%	47%	55%	47%			
Parkland	51%	30%	55%	38%			
Environmental Justice	85%	74%	75%	70%			
Community Cohesion	45%	32%	60%	43%			
Aesthetics	38%	17%	40%	21%			
Urban Design	55%	26%	55%	34%			
Accessibility	79%	62%	70%	57%			
Mobility	77%	60%	68%	55%			
Economic Growth	77%	57%	68%	53%			
Residential Relocation	53%	30%	45%	26%			
Business Relocation	42%	25%	36%	23%			
Land Use	83%	72%	79%	70%			
Historic/Archeological	58%	40%	53%	36%			
Marine/Fisheries	23%	17%	28%	21%			
Stormwater/Drainage	58%	38%	53%	36%			
Civil Rights	51%	30%	51%	32%			
Abutter/Landowner	34%	17%	30%	23%			

<u>List the decision support systems or simulation models you currently use to estimate environmental impacts and for what levels of decision making you use them</u> (Part 1, Question 3).

Overall, there was a relatively low response rate on this question. Users who did select an impact area tended to enter multiple models for each impact area; to avoid displaying multiple responses on each survey for an impact area, the percentages calculated for each transportation lifecycle area were

based only on the first response per impact areas. These numbers should be regarded as a preliminary reflection of decision support and simulation model system usage.

States tended to use models for Air Quality and Noise, emphasizing planning and projects. MPOs tended to use models for Air Quality and Land Use, emphasizing planning. Some models stood out as used by multiple respondents from both States and MPOs:

- Air Quality Mobile
- Noise The Noise Model, Stamina
- Wildlife HEP.

Combine

Impact	Plannin	Programmin	Project	O&M
Land	29%	13%	14%	0%
Air	38%	18%	24%	4%
Water	8%	1%	11%	3%
Noise	15%	5%	20%	4%
Energ	5%	1%	3%	1%
Economic	13%	5%	6%	0%
Wildlife and	6%	3%	10%	0%
Stormwater Management &	9%	1%	10%	5%
Othe	15%	8%	13%	0%

State (Part 1,

Impact	Plannin	Programmin	Project	O&M
Land	15%	7%	15%	0%
Air	37%	7%	48%	4%
Water	11%	4%	30%	4%
Noise	30%	15%	56	11%
Energ	4%	0%	4%	4%
Economic	4%	4%	7%	0%
Wildlife and	11%	4%	22%	0%
Stormwater Management &	15%	4%	22%	15%
Othe	7%	7%	19%	0%

MPO (Part 1,

MIFO (Fait 1,						
Impact	Plannin	Programmin	Project	O&M		
Land	36%	15%	13%	0%		
Air	38%	23%	11%	4%		
Water	6%	0%	2%	2%		
Noise	8%	0%	2%	0%		
Energ	6%	2%	2%	0%		
Economic	17%	6%	6%	0%		
Wildlife and	4%	2%	4%	0%		
Stormwater Management &	6%	0%	4%	0%		
Othe	19%	8%	9%	0%		

Do you have a GIS? If yes, do you have a database containing metadata? (Part 1, Question 5 State; Part 1 Question 4 MPO) As expected, the vast majority of States and MPOs indicated that they do have at least some form of a GIS, and half the MPOs indicated that they have a metadata database as well.

Table 0-4: State & MPO Response to GIS/Metadata Implementation

	State	MPO	Combined
GIS	74%	92%	86%
Metadata*	NA	51%	NA

^{*}Only asked on MPO survey

If yes, please provide a list of data coverages:

Table 0-5: State GIS Coverages

Table 0-5: State GIS Coverages
State GIS Coverages
Arizona: Air Quality; Mapping for Transportation Assumptions; Population; Transportation Planning; Transportation Programming
Canada: GIS under development
Canada: All infrastructures; population; specific industries; gravel reserves
Canada: CARIS; wetland information; geology; hydrogeology
Canada: Highways
Hawaii: Location of proposed developments. Brief information on the development
Kansas: Historical; Archeology; Soils; Wetland; Cultural Habitat; Streams; Tiger Files; Land Cover
Kentucky: Soils; Archaeology; Wetlands; Endangered Species; NWI; Historic (Underway); Geology
Maine: Roads; Streams; Hydric Soils; NWI Maps; Surficial geology; Coastal characterization; Census data; Cover Type
Massachusetts: Roadway Functional Classification; Access Control; Bridges; Railroads; Active Construction Projects; Dept. Maintenance Facilities; Water Supply Resources; Ortho-photos; Rare & Endangered Species; District-County-RPA-RTA-Legislative Boundaries
Michigan: Numerous
Missouri: Travelways; Bridge Locations; Census Data; Cemeteries; Public Lands; Land Use; Soils; Geology; Floodplains; Land Cover; Wetlands; Watersheds; Streams; Lakes; Sensitive Species; Habitats
Oklahoma: GIS is in development stage. Env. Data is not included in years 1-3
Other: Populations; major structures; zoning & land use; vegetation; CERCLA/RCRA
Other: Cultural Resources - Location and Significance; Wetlands - USFWS Wetlands Mapping; PA Natural Diversity Index; Census Data; PA Fish and Wildlife Data Base; Underground Storage Tank Inventory
Other: T&E wetlands; high quality wetlands; special waste; land use; ground cover; floodway/floodplain; forest preserves; natural areas; nature preserves; cultural sites; rail; road; municipal/county boundaries; rivers/lakes/streams; aerial photography; etc.

Wetlands; Archeological

Pennsylvania:

State GIS Coverages

South Carolina:

GIS is developed by our planning office. Coverages include most natural/human resources.

Utah:

Cultural Resources; Demographics; Wetlands

Washington:

See attached list. Also archeology data model being developed.

State transportation network; wildlife and fish habitats/species; hydrography; incorporated cities & counties; digital elevation models; (30M&10M) water quality impairments; fish passage barriers; stormwater outfalls; ground & surface water protection zones

Table 0-6: MPO GIS Coverages

MPO GIS Coverages

Anderson Area Trans. Study (South Carolina):

Streams and waterbodies, zoning, land use (present & projected) parks, population by density & income

Do not have geology, wetlands, hazardous waste sites, and wildlife

Ass'n of Central Ok Gov'ts (Oklahoma):

Population, employment, land use at traffic zone level

Augusta (Georgia):

Hydrology, topo, wetland, transportation, land use, drainage basin, zoning.

Baltimore Regional Trans Board (Maryland):

Demographic, environmental, transportation, infrastructure, travel and demand forecasting model networks, land use, municipalities transit, census boundaries zip code boundaries, TAZZ boundaries, hydro features, state and county boundaries, crime statistics, designated "smart growth" areas.

Bannock Planning Organization (Idaho):

Population, employment, transportation

Baton Rouge (Louisiana):

Population employment housing school attendance

Biloxi/Gulfport & Pascagoula (Mississippi):

Population; land use; wetlands; traffic count; functional classified roads zoning; social economics; flood plain/FEMA

Brownsville MPO (Texas):

Streets, parcels, resacas (bodies of H20) canals, and ditches

Bryan/College Station MPO (Texas):

Roads, hydrology, zoning, building permits, and land use

Calhoun Area MPO (Alabama):

Wetlands; Historic Areas; Cemeteries; Slope; Sink Holes

Capital Area (Raleigh) (North Carolina):

Land use type, zoning pop & emp., DMV records, historic properties, wetlands, income, racial data, parks, streams, streets, rail lines and flow date

Central Conn. Regional Planning Agency (Connecticut):

Census data; Wetlands; Land Use; Zoning; Geology; Transportation; Pavement Management

Charlotte County Punta Gorda (Florida):

Public lands, strategic habitat conservation areas, listed species site., scrub jay metapopulations, flood plain, watersheds, wetlands, regionally-significant natural resources, specifically designated watersheds/waterbodies, coastal high hazards, storm surge, urban service area (inc infill), tar valuation for EJ) address coverage for EJ client matching neighborhoods, historic places, parks, Taz with population, regional trails, hazardous waste sites, churches.

Community Planning Association of Southwest Idaho (Idaho):

Basemap, flood plain, TAZ, zoning

MPO GIS Coverages

Corpus Christi (Texas):

Land Use and Demographic Data

Dover/Kent County (Delaware):

Population, employment, land use, zoning transportation systems.

Fargo-Moorhead Metro Council of Gov'ts (North Dakota):

Centerline, sails, wetlands, hist/Arch, land use, row, utilities floodplanning

Gadsden/Etowah (Alabama):

Street, Wetlands, Soils, Hydro., parks, city limits, railroads.

Hampton Roads (Virginia):

NWI, Flood Data, Soils Data, Landuse, Shoreline, Traffic Counts

High Pint (North Carolina):

Land use, wetlands, historic properties, etc.

Indianapolis (Indiana):

Population, employment, household income and transportation network attributes

Jackson (Mississippi):

Population, dwelling units school enrollment, employment by place of work, floodplains/wetlands, permanent condition, traffic volumes, traffic capacities

Jackson Urban Area MPO (Tennessee):

Population, soil types, landuse, flood plain, and wetlands

Killeen-Temple (Texas):

Land use, population, employment, and hydrology

Kyova Interstate Planning Commission (West Virginia):

Environmental Justice, Average Daily Traffic, Traffic Analysis Zones(TAZs), all the information that can be obtained from the TIGER files from the US Census Bureau

Las Cruces (New Mexico):

Census, districts (City Council, schools, congressional). Truck and Bus Routes, streets, zoning, land use

Madison County Council of Gov'ts (Indiana):

Census, Topo, Soils, Wetlands, Traffic, Storm water

Maricopa Association of Governments (Arizona):

Street centerlines, land use, population, employment housing units, census geography, land features.

Metro. Transp. Commission (San Francisco Bay Area) (California):

Census geography & demographic data; disadvantaged areas; zip codes; legislative districts; transportation networks; water features; landmarks & cultural features; travel analysis zones (TAZ); super districts; MTZ's Metropolitan Transportation System (MTS); open space; farmlands; digital orthophotquartenquad (DOQQ) images; digital elevation models (DEM); Transportation Improvement Program (TIP) projects; cities; counties; urbanized areas

Metroplan Central (Arkansas):

Roads, land use, digital elevation hydro., rails, zoning, political subdivisions, steep slopes, flood plains, bridges, census geography, traffic zones, land cover, LandSAT TM imagery soils, cultural features, parks, forests, military reservations, sewerage, water service, goods movement, features.

Miami Urbanized Area (Florida):

Transportation-related data: social-economic data transit, traffic, A/Q, bicycle/pedestrian, roadway systems, pedestrian craster The FSUTMS-based transportation network (roadways & transit) for the simulation model and TAZ based demographic data are the primary analytic tools. GIS, per se, is not used for most analyses, though country-wide GIS, with roads, infrastructure, and a variety of shape file is available. The MPO Bike/red program Uses Arc-View GIS to map variety of items relevant to their program.

Orlando Urbanized Area (Florida):

Population Employment, Land Use, Wetlands, Jurisdictional Boundaries

MPO GIS Coverages

Panama City, Fort Walton Beach, Pensacola (Florida):

We have all the data coverages that the University of Florida GeoPlan Center has on County CD's https://www.geoplan, ufl.EDU

Rapid City Area (South Dakota):

Ortho photography, geology, soils, land use, zoning, floodplain, water & sewer, streets

RI Statewide Planning Program (Rhode Island):

See Attached

Semcog (Michigan):

Roads, rails, crashes, trans., projects, land use, land cover, population, other census data, hydro, community/economic development info. Intermodal facilities, more

So California Association of Govt's. (California):

Various, land use, vegetation, hydrology, sails geology, and wetlands

So. California Association of Governments (SCAG) (California):

Have 2,400+ coverages, including census; existing land use; general plan land use; environmental; political coverages

St Cloud (Minnesota):

Wetlands, soils, land use, roads, sensitive environmental areas, tazs, lakes and rivers.

Wasatch Front Regional Council (Utah):

Population, slope, dwelling units, water bodies, master plans, wetlands, income, schools, employment

West Memphis MPO (Arkansas):

In beginning stages of establishing GIS for our area.

Wichita, Kansas (Kansas):

Dwelling Units, Soils, Rivers and Streams, Streets and Highways, Groundwater Pollution Sites

Wichita/Sedgwick County (Kansas):

Dwelling units, soils, rivers, and streams. Streets and Highways, ground water, pollution sites

Wilmington Are Planning (Delaware):

Population, employment, highway, and rail system, governmental boundaries, and land use

York County (Pennsylvania):

Population, land uses, geology, wetlands

What do you think are the metadata requirements of an EIM&DSS?

Table 0-7: MPO Metadata Coverages

MPO Metadata Coverages

Anderson Area Trans. Study (South Carolina):

Projection, source, dates, methodology, coverages

Augusta (Georgia):

Accuracy, precision

Biloxi/Gulfport & Pascagoula (Mississippi):

The parameters; accuracy of data and what it can be used for

Bryan/College Station MPO (Texas):

For some coverages we have such metadata but not all

Capital Area (Raleigh) (North Carolina):

five, format, source, update, contents, type (linear, point, area)

Charlotte County Punta Gorda (Florida):

Field definitions, category definitions, source with email address, scale of source data, date of data, date of data entry

Community Planning Association of Southwest Idaho (Idaho):

Date of data, scale

MPO Metadata Coverages

Corpus Christi (Texas):

Important for decision making and planning

Hampton Roads (Virginia):

Same as standard requirements associated with any components of an EIM & DSS

Indianapolis (Indiana):

Good idea

Killeen-Temple (Texas):

Unknown

Las Cruces (New Mexico):

Unknown

Madison County Council of Gov'ts (Indiana):

Critical & Very Essential

Maricopa Association of Governments (Arizona):

A thorough metadata database would be required.

Metroplan Central (Arkansas):

Service, date, accuracy, contact person/agency, format, type/description

Miami Urbanized Area (Florida):

Apart from technical data structure attributes, source as well as dates, quality etc should be included

Panama City, Fort Walton Beach, Pensacola (Florida):

Sources of data, dates, quality of data, contact person

Puget Sound Regional Council (Washington):

The system would need to be well documented

RI Statewide Planning Program (Rhode Island):

See Attached RIGIS Standards

So California Association of Govt's. (California):

Similar to GIS

So. California Association of Governments (SCAG) (California):

in beta test

St Cloud (Minnesota):

Must be seamless with national standards.

<u>Do you maintain SOPs and/or flowcharts for each of the following</u> (Part 1, Question 6 State; Part 1 Question 5 MPO): The majority of respondents did not keep an SOP and/or flowchart for Significant Operational and Maintenance Enhancements. About half the State respondents keep SOPs and/or flowcharts for Long Range and Transportation Improvement Plans and Major Projects and Investments. The majority of the MPOs kept SOPs and/or flowcharts for Long Range and Transportation Improvement Plans, fewer for Major Projects and Investments.

Table 0-8: State & MPO Flowcharts Response

Flowchart	State	MPO	Combine
Long Range	41%	75	64
S/TI	48%	75	66
Major Projects &	52	34%	40%
Significant Operational	19%	11%	14%
Significant Maintenance	15%	9%	11%

Do you have any suggestions regarding how an EIM&DSS could improve the business process in order to reduce delay in decision making (Part 1, Question 7 State; Part 1 Question 6 MPO)?

Table 0-9: State EIM&DSS Suggestions

State EIM&DSS Suggestions

Arizona:

Centralizing the data for all of the issues that have been described would greatly improve the processes.

Canada

By integrating all environmental analysis phases in the global decision process. However it requires changes in the methods of doing business.

Illinois:

Project Development would include the appropriate information to identify issues/resources to make modifications for better projects; Data validation with error notification would be helpful; Sharing information electronically is faster and more accurate.

Kentucky:

Not at this time.

Oklahoma:

A methodology for comparing different impacts would be useful. I.e., is it more detrimental to impact a haz. waste site, or a archeological site?

Other

Include a model which attempts to convey values for what has been in the past only qualitatively provided: Ex: public access = \$ per person use, area of total wetlands = \$, Tree = \$

Quantify externalized environmental elements in \$\$

Other

Improve data collection analysis and management; Make information readily available and improve communications; Make document preparation efficient; Reduce paper; Move toward collaborative decision making and away from reactive decision making

South Carolina:

A support system that outlined the entire project development process and associated time frames for completion of activities would show the areas of concern. These areas could be broken down into constituent parts for further analysis. This would show whether delays were caused by internal or external decision-making processes.

Utah:

Provide a data layer similar to ArcView, this would assist in analysis and presentation.

Washington

We are currently conducting a needs assessment for an EMS for WSDOT. We believe such a system can help by improving access to information on environmental regulations and processes, clarify training requirements, institutionalize and standardize use of environmental data, and provide reports on compliance, mitigation commitments, and permitting time lines that can lead to improvements in delivery schedules, cost estimates, and environmental outcomes.

Table 0-10: MDO EIM&DSS Suggestions

MPO EIM&DSS Suggestions

Anderson Area Trans. Study (South Carolina):

We simply do not have enough information to make informed decisions with regards to environmental impacts. We don't see those until the EIS stage which is often too late. I have a background in Environmental Science & Economics and therefore sensitive to these issues my predecessors were not.

Augusta (Georgia) :

Stakeholder friendly system

Brownsville MPO (Texas):

May help

Bryan/College Station MPO (Texas):

No comment other than from the jargon in this survey I still have had a hard time understanding the scope of your proposed EIM &DSS

Charlotte County Punta Gorda (Florida):

Early involvement of resource agencies common environmental database for transportation and resource agencies, involvement of MPOs in initial NEPA stages

MPO EIM&DSS Suggestions

Corpus Christi (Texas) :

When the results of data models analyzed through rules and policies would provide information that will help in planning, programming, and decision making

Dover/Kent County (Delaware) :

Require State DOTS to share information at the project level more frequently with the MPO.

Fargo-Moorhead Metro Council of Gov'ts (North Dakota):

Nο

Hampton Roads (Virginia):

Nο

Harrisburg (Pennsylvania):

Please do not assume all agencies operate at maximum tech. Efficiency or use same tech. Develop a "Decision Support System" that keeps politics to a minimum!

High Pint (North Carolina):

Nο

Jackson (Mississippi):

Operational enhancements = Cong. Manage System

Transportation maintenance program = Pavement Manage System

Jackson Urban Area MPO (Tennessee):

Such a system could help identify possible environmental impacts early in the process and allow for possible changes in design, if feasible

Killeen-Temple (Texas):

Nο

Las Cruces (New Mexico):

None

Madison County Council of Gov'ts (Indiana):

No suggestions at this time.

Maricopa Association of Governments (Arizona):

The availability of EIM&DSS might result in a marginal reduction in the time required to perform technical environmental studies.

Panama City, Fort Walton Beach, Pensacola (Florida):

We are working with FOOT to develop Florida's Environ. Streamlining Process. I see the 2 processes being similar. If a good and acceptable EIM&DSS were in use, MPOs will use it while developing concepts for the long range trans. Plan. Information on projects and impacts could be used by the MPO to screen projects. The database would then be forwarded to environmental resource agencies to initiate early involvement and an early environ. Screening. As the MPO refines project concepts, with the assistance of the early environ. Screening, a second better screening takes place as the project is identified in the "Trans. Improv. Prog "Early involvement, project screening and building of a project database which is electronically transmitted and reviewed will improve (decrease) delays of viable trans. Projects.

Puget Sound Regional Council (Washington):

Streamline the information system. Identify the cost to maintain the system and ways to minimize costs.

So California Association of Govt's. (California):

Ensure project development and implementation process incorporates and utilities available environmental regulatory compliance procedures in pre-planning activities

St Cloud (Minnesota):

It could reduce time gathering data if maintained properly to keep information up- to- date. It could also help streamline environmental analysis for corridor studies.

Thurston Regional Planning Council (Washington):

Monitor progress of project applications and prompt reminders.

York County (Pennsylvania):

None

Planning/Programming Findings

Please enter a check if you perform environmental analysis activities for different types of transportation planning and plans (Part 2 Question1).

Overall response to this question was limited; Long Range Planning and Corridor Planning were top planning types for both States and MPOs, although the States also responded strongly to State Highway Plans. The responses tended to cluster in the first two to three categories (alternative plans, planning results as input, and scoping meetings). Calculation of cumulative impacts and preparation of environmental assessments or impact statements response rate was very low. One major exception to this is the State Corridor Planning response, which rated all the areas at greater than 50%; the MPO Corridor Planning response was also the only one for environmental assessment and environmental impact statement preparation that exceeded 20%.

		Combined			
Type of Planning	Do you define alternative	Do you use	Do you conduct	Do you assess the	Do you prepare an
	plans and assess their	planning analysis	scoping	cumulative effects o	f environmental
	environmental, social,	results as input into	meetings with	different types of	assessment or
	and economic impacts?	subsequent levels o	f outside	social, economic,	impact statement?
		decision making?	regulatory	and environmental	
			agencies?	impacts?	
Long Range Planning	59%	65%	34%	36%	13%
System Planning	36%	44%	18%	19%	4%
Policy Planning	24%	33%	14%	15%	4%
Strategic Planning	26%	28%	13%	14%	8%
Corridor Planning	69%	64%	43%	35%	31%
Intermodal Plan	28%	36%	16%	14%	9%
State/Regional Highway	41%	51%	25%	25%	16%
Plan					
State/Regional Rail Plan	19%	25%	20%	14%	8%
State/Regional Airport Plan	23%	29%	19%	16%	10%
State/Regional	10%	16%	10%	5%	5%
Waterways/Port Plan					
State/Regional Transit Plan	35%	44%	23%	23%	11%
State/Regional Intercity Rai	10%	19%	13%	13%	6%
Passenger Plan					
State/Regional Bike Plan	29%	36%	16%	16%	6%
State/Regional Recreationa	15%	18%	8%	8%	4%
Trails Plan					
Planning Elements	34%	36%	19%	16%	6%
TCM/TSM					

	•	State (Part 2, Questi	ion 1)		
Type of Planning	Do you define alternative	Do you use	Do you conduct	Do you assess the	Do you prepare an
	plans and assess their	planning analysis	scoping	cumulative effects o	f environmental
	environmental, social,	results as input into	meetings with	different types of	assessment or
	and economic impacts?	subsequent levels of	outside	social, economic,	impact statement?
		decision making?	regulatory	and environmental	
			agencies?	impacts?	
Long Range Planning	44%	56%	41%	30%	11%
System Planning	37%	52%	26%	15%	4%
Policy Planning	26%	41%	22%	19%	4%
Strategic Planning	26%	26%	15%	11%	7%
Corridor Planning	85%	78%	63%	52%	52%
Intermodal Plan	26%	41%	26%	11%	4%
State Highway Plan	44%	63%	44%	37%	26%
State Rail Plan	22%	33%	37%	19%	4%
State Airport Plan	33%	41%	33%	22%	11%
State Waterways/Port Plan	15%	22%	19%	7%	7%
State Transit Plan	22%	33%	19%	19%	11%
State Intercity Rail	11%	26%	15%	11%	4%
Passenger Plan					
State Bike Plan	15%	22%	15%	7%	4%
State Recreational Trails	7%	15%	7%	4%	0%
Plan					
Planning Elements	19%	30%	11%	15%	7%
TCM/TSM					

MPO (Part 2, Question 1)

		MPO (Part 2, Quest	ion 1)		
Type of Planning	Do you define alternative	Do you use	Do you conduct	Do you assess the	Do you prepare an
	plans and assess their	planning analysis	scoping	cumulative effects o	environmental
	environmental, social,	results as input into	meetings with	different types of	assessment or
	and economic impacts?	subsequent levels o	f outside	social, economic,	impact statement?
		decision making?	regulatory	and environmental	
			agencies?	impacts?	
Long Range Planning	66%	70%	30%	40%	13%
System Planning	36%	40%	13%	21%	4%
Policy Planning	23%	28%	9%	13%	4%
Strategic Planning	26%	28%	11%	15%	8%
Corridor Planning	60%	57%	32%	26%	21%
Intermodal Plan	28%	34%	11%	15%	11%
Regional Highway Plan	40%	45%	15%	19%	11%
Regional Rail Plan	17%	21%	11%	11%	9%
Regional Airport Plan	17%	23%	11%	13%	9%
Regional Waterways/Port	8%	13%	6%	4%	4%
Plan					
Regional Transit Plan	42%	49%	25%	25%	11%
Regional Intercity Rail	9%	15%	11%	13%	8%
Passenger Plan					
Regional Bike Plan	36%	43%	17%	21%	8%
Regional Recreational Trails	19%	19%	8%	9%	6%
Plan					
Planning Elements	42%	40%	23%	17%	6%
TCM/TSM					

<u>Please enter a check if you perform environmental analysis activities for different types of transportation programming and programs (Part 3, Question 1 State; Part 2, Question2).</u>

States tended to answer this question at greater rates than the MPOs. The only category for States which displayed a greater than 50% response rate for any of the programming types was using programming analysis input results as input into subsequent levels of decision making. MPOs' greatest emphasis, which never exceeded 35% was on Transportation Improvement Programs, and the responses were fairly evenly spread across the categories, with the exception of environmental assessments or impact statements.

Combined

Type of Programming	Do you define	Do you use	Do you conduct	Do you assess the	Do you prepare
	alternative programs	programming analysis	scoping	cumulative effects of	an
	and assess their	results as input into	meetings with	different types of	environmental
	environmental, social,	subsequent levels of	outside	social, economic,	assessment or
	and economic	decision making?	regulatory	and environmental	impact
	impacts?		agencies?	impacts?	statement?
State Transportation Improvement Program (STIP)*	NA	NA	NA	NA	NA
Metropolitan Transportation Improvement Program (TIP)	31%	43%	29%	24%	8%
Modal Programs	21%	29%	16%	15%	11%
Other Specific Programs	4%	6%	6%	1%	0%

^{*}Only asked on State survey

STATE (Part 3, Question 1)

Type of Programming	Do you define	Do you use	Do you conduct	Do you assess the	Do you prepare
	alternative programs	programming analysis	scoping	cumulative effects of	an
	and assess their	results as input into	meetings with	different types of	environmental
	environmental, social,	subsequent levels of	outside	social, economic,	assessment or
	and economic	decision making?	regulatory	and environmental	impact
	impacts?		agencies?	impacts?	statement?
State Transportation					
Improvement Program	33%	74%	41%	33%	19%
(STIP)*					
Metropolitan					
Transportation	33%	59%	30%	37%	11%
Improvement Program	3370	39 /0	30 /0	37 70	1170
(TIP)					
Modal Programs	26%	44%	19%	19%	15%
Other Specific Programs	7%	15%	11%	4%	0%

^{*}Only asked on State survey

MPO (Part 2. Question 2)

		WIFU (Fait 2, Questi	JII <i>4)</i>		
Type of Programming	Do you define	Do you use	Do you conduct	Do you assess the	Do you prepare
	alternative programs	programming analysis	scoping	cumulative effects of	an
	and assess their	results as input into	meetings with	different types of	environmental
	environmental, social,	subsequent levels of	outside	social, economic,	assessment or
	and economic	decision making?	regulatory	and environmental	impact
	impacts?		agencies?	impacts?	statement?
Metropolitan					
Transportation	30%	34%	28%	17%	6%
Improvement Program	30 /0	J4 /0	20 /0	11/0	078
(TIP)					
Modal Programs	19%	21%	15%	13%	9%
Other Specific Programs	2%	2%	4%	0%	0%

<u>Do you hold public hearings or meetings on all types of plans/programs listed above</u> (Part 2 Question 2 and Part 3 Question 2 State; Part 2 Question 3 MPO)?

This question asked respondents if they held hearings for the entire list of plans/programs rather than checking each category individually. Less than 50% of States indicated that they did hold hearings for all, most used the next question to list specifically the items that provoked hearings for them. The majority of MPOs indicated that they do hold hearings and meetings for all plans and programs.

Table 0-11: State & MPO Response to Planning Hearings/Meetings

Hearings/Meetings	State	MPO	Combined
Planning*	44%	NA	NA
Programming Hearings*	33%	NA	NA
Total Hearings (Average)	39%	72%	61%

^{*}Distinction drawn only on State Survey

If not, list those types of plans/programs for which you do hold public hearings or meetings.

Table 0-12: State Response to Plans and Programs

State Plan Hearings
California California
TSIP input is provided to the "Lead Agency"
to hold required meetings or hearings
Canada 1
where public so desires
Canada 2
road construction
Corridor Planning
bridge projects
Ferry services
Canada 3
Corridor Planning
-
Kentucky Chala Waterway Plan
State Waterways Plan
Long Range
System
Policy
Intermodal
State Highway
Missouri
Hold meetings as part of the STIP comments.
Do not hold public hearings until have a project.
<u>Nebraska</u>
State Airport Plan
Long Range Plan
State Rail Plan
State Highway Plans
Corridor Plans
<u>Oklahoma</u>
Corridor plans
Other 1
Environmental Assessments
Environmental Impact Statements

State Plan Hearings
Corridor Planning
Other 2
Those requiring consensus due to political press
Those mandated by law or regulation
<u>Utah</u>
Recreational Trails
State Airport & Transit
Strategic Planning
Policy Planning
West Virginia
Corridor plans
Wyoming
Corridor Planning
State Program Hearings
Canada1
ferries
bridges
corridors
Canada2
Project specific transportation improvements
Other1
Major Improvements
Other2
Politically sensitive - consensus building is imp.
As required by law or regulation
South Carolina
Modal Programs - Transit, Bicycle
Metro TIPs
State TIP
<u>Utah</u>
STIP Workshops on a Region Level
New Projects for New Corridors
West Virginia
STIP
MTIP

Table 0-13: MPO Response to Plans and Programs

MPO Planning/Programming Hearings
Calhoun Area MPO (AL)
TIP
IRTP
Paratransit Plan
Sec. 5307 Application/Program
Metro. Transp. Commission (San Francisco Bay Area) (CA)
Long Range Planning
Corridor Planning
Regional Airport Plan
Regional Waterways and/or Port Plan

MPO Planning/Programming Hearings
TCM/ISM
Metropolitan TIP
Dover/Kent County (DE)
Transportation Improvement Program
High Pint(NC)
MTIP
Brownsville MPO (TX)
MTP Metro Transportation Plan TIP
Hampton Roads (VA)
Regional Highway Plan
Regional Transit Plan
Regional Bike Plan
TIP
Augusta (GA)
Plans for public mtg is req. as a cond.
Baltimore Regional Trans Board (MD)
TIP
Long Range Plan
Bicycle, Pedestrian and Greenway Plan
Semcog (MI)
Transit
TIP
Long Range Plan
Corridor Studies
Panama City, Fort Walton Beach, Pensacola (FL)
The MPO holds meetings and public hearings on
those planning activities which are checked
Puget Sound Regional Council (WA)
TIP
Modal Programs (as part of Long Range Plan)
Corpus Christi (TX)
Metropolitan Trans. Plan (Long Range Plan)
Transportation Improvement Program
Thurston Regional Planning Council (WA)
Long Range Regional Plan

Please check which models, management systems, and decision support systems you currently use to support the planning or programming process.

The Standard 4-Step Transportation model received very strong responses from both the States and the MPOs. In addition, the States had high responses on Pavement and Bridge Management Systems, while the MPOs tended to focus on Traffic Simulation models. Neither group entered many checks for using the outputs from these models for environmental analysis, except for the Standard 4-Step model.

Combined

Combined					
Model	Do you use for planning	In the planning or programming process, do you use			
	or programming?	environmental analysis outputs from the			
		model/system or use the model/system outputs as			
		input into environmental simulation models?			
Standard 4-Step	79%	38%			
Traffic Simulation Models	39%	16%			
ITS Deployment Analysis System	20%	6%			
Highway Performance Monitoring System	36%	10%			
Highway Economic Requirements System	4%	0%			
Pavement Management System	34%	2%			
Bridge Management System	26%	2%			
Intermodal Management System	13%	2%			
Public Transit Management System	16%	1%			
Congestion Management System	42%	7%			
Maintenance Management System	NA	NA			

State (Part 2, Question 3/Part 3, Question 3 - Average)

Model	Do you use for planning	In the planning or programming process, do you use
	or programming?	environmental analysis outputs from the
		model/system or use the model/system outputs as
		input into environmental simulation models?
Standard 4-Step	52%	22%
Traffic Simulation Models	35%	11%
ITS Deployment Analysis System	19%	6%
Highway Performance Monitoring System	43%	11%
Highway Economic Requirements System	6%	0%
Pavement Management System	61%	6%
Bridge Management System	63%	6%
Intermodal Management System	15%	6%
Public Transit Management System	17%	2%
Congestion Management System	39%	9%
Maintenance Management System*	11%	0%

^{*}State Programming Section only

MPO (Part 2, Question 3)

Model	Do you use for planning	In the planning or programming process, do you use
	or programming?	environmental analysis outputs from the
		model/system or use the model/system outputs as
		input into environmental simulation models?
Standard 4-Step	92%	45%
Traffic Simulation Models	42%	19%
ITS Deployment Analysis System	21%	6%
Highway Performance Monitoring System	32%	9%
Highway Economic Requirements System	4%	0%
Pavement Management System	21%	0%
Bridge Management System	8%	0%
Intermodal Management System	11%	0%
Public Transit Management System	15%	0%
Congestion Management System	43%	6%

Project Development Findings

For each social, economic, and environmental area, please place a check in those cells where you anticipate your current and future needs for information and for environmental outputs from decision support systems (Part 4, Question 1 State). State respondents tended to emphasize the importance of environmental areas such as air quality, hazardous waste, and land use

over the social areas such as community cohesion, aesthetics, and urban design. Economic areas such as economic growth and residential and business relocation were less heavily emphasized but still received around 40% responses. A notable exceptions to the lower social ratings trend is the historic/archeological area; two-thirds of respondents valued it. These findings are consistent with the Part 1 findings that emphasized the importance of covering all environmental areas for an EIM&DSS.

State* (Part 4, Question 1)

Environmental, Social, and	Current Environmental Assessment		Future Environmental Assessment	
Economic Area	Needs		Needs	
	Information	Decision Support	Information	Decision Support
Air Quality	63%	63%	70%	70%
Water Quality	59%	52%	63%	59%
Noise	70%	67%	67%	70%
Hazardous Waste	70%	44%	70%	52%
Solid Waste	59%	33%	59%	41%
Wildlife	63%	56%	63%	56%
Vegetation	59%	44%	59%	52%
Wetland	59%	59%	59%	63%
Parkland	56%	41%	56%	44%
Environmental Justice	52%	44%	48%	41%
Community Cohesion	48%	26%	44%	33%
Aesthetics	44%	33%	52%	41%
Urban Design	37%	26%	41%	30%
Accessibility	48%	30%	44%	41%
Mobility	41%	33%	44%	44%
Economic Growth	52%	33%	52%	44%
Residential Relocation	44%	41%	44%	44%
Business Relocation	44%	37%	44%	41%
Land Use	70%	56%	67%	70%
Historic/Archeological	67%	67%	67%	67%
Marine/Fisheries	44%	30%	44%	33%
Stormwater/Drainage	59%	67%	63%	67%
Civil Rights	41%	26%	33%	22%
Abutter/Landowner	44%	33%	41%	37%

^{*}This section was not included on the MPO survey.

Operations Findings

Please enter a check in those cells where you anticipate your current and future needs for environmental information and environmental outputs linked to decision support systems for operations (Part 5, Question 1 State; Part 3, Question 1 MPO). States rated these areas fairly evenly, placing a slight emphasis on Intelligent Transportation System needs in the future. MPOs echoed the States' responses, with a slightly lower level of importance granted to each operations area.

Combined

Environmental, Social, and Economic Area	Current Environmental Assessment Needs		Future Environme Nee	
	Information Decision Support		Information	Decision Support
Incident Management	43%	30%	38%	34%
Intelligent Transportation Systems	53%	43%	59%	50%
Traffic Signal Control	35%	28%	34%	26%

State (Part 5, Question 1)

Environmental, Social, and Economic Area	Current Environmental Assessment Needs		Future Environme		
	Information Decision Support		Information	Decision Support	
Incident Management	48%	41%	48%	52%	
Intelligent Transportation Systems	52%	44%	67%	56%	
Traffic Signal Control	44%	30%	48%	33%	

MPO (Part 3, Question 1)

Environmental, Social, and Economic Area	Current Environmental Assessment Needs		Future Environmen	
	Information Decision Support		Information	Decision Support
Incident Management	40%	25%	32%	25%
Intelligent Transportation Systems	53%	42%	55%	47%
Traffic Signal Control	30%	26%	26%	23%

If there were five types of information you could obtain from an EIM&DSS to support operations, what would they be (Part 5, Question 2 State)?

Table 0-14: State Operations Suggestions

State Operations Suggestions
<u>Alaska</u>
Real-time city-wide transportation MOEs
Air quality in non attainment zones
Real-time weather along transportation corridors
MOEs: throughput, total delay, average speed, etc.
Arizona
Air Quality Information (Best Practices)
ITS Enhancements
Incident Management Enhancements
State of the art traffic controls
Transp.Planning & Env processes (best Practices)
Canada 1
vehicle noise pollution
env cost of congestion (vehicle delays)
water, air & soil contamination from gravel pit op
environmental cost of vehicle collision cleanup
env cost of dangerous goods spills
Kentucky
Air quality analysis
Maine
Air Quality improvements by implementing ITS proj.
Massachusetts
Changes in environmental laws (Fed. & State)
Road waste disposal costs
Road waste disposal locations
Winter materials effects - new products
Classification of road waste
Missouri Missouri
Vehicle Noise-Typ Values & Acc Model Tool
Vehicle Fuel Consump-Typ. Values & Acc. Model Tool
Vehicle Emiss-Typical Values & Accurate Model Tool
Nebraska
Sign Inventory with low-impact data gathering reqs Freeway Operations Management
Oklahoma
Effects of ITS components given:
Relationship of speeds to emissions (user costs)
Emission changes as result of capacity restriction
geometrics, volumes, exist emiss
Predict improvement to air based on ea type of ITS
component added
Dynamic sim model-scenarios lane closure/user cost
Other 1
Underground Storage Tank
Mitigation - runoff, noise, walls, wetlands
Mitigation Commitment & Tracking/Implementation
Waste Streams
Facilities (Storage, Equipment, Maintenance)
Other 2
Comparison of with similar facilities nationwide
Breakout of classification of facility patronage

State Operations Suggestions
Sensitivity analysis of facility patronage
Regression anal. of correlating factors of patron.
Analysis of reports for patterns
<u>Pennsylvania</u>
Impact of ITS Projects/Applications on Air Quality
HAZMAT/MSDS Information
South Carolina
Env impact of coord signal control vs non-coord
Env effects of incident management program
<u>Washington</u>
Compliance tracking
Permit Schedules
Environmental procedures
Points of contact
BMPs
West Virginia
Traffic simulation
Air quality
Accessibility
Wyoming
Quantify impacts - delay, congestion, queue length
Alternate routing if possible

Maintenance Findings

Please enter a check in those cells where you anticipate your current and future needs for environmental information and environmental outputs linked to decision support systems for maintenance (Part 6, Question 1 State; Part 3 Question 1 MPO). States showed a far greater interest in maintenance topics than MPOs did. The only issues that MPOs rated greater than a 25% response rate was ITS maintenance. ITS maintenance was important to States, but bridge, landscaping, and other vegetation management were among the others that were rated higher.

Combined

Environmental, Social, and Economic Area	Current Environmental Assessment Needs			nmental Assessment Needs
	Information	Decision Support	Information	Decision Support
Pavement Maintenance	24%	25%	23%	23%
Shoulder Maintenance	18%	19%	16%	20%
Bridge Maintenance	29%	26%	21%	21%
Landscaping	25%	15%	24%	15%
Other Vegetation Management	23%	19%	21%	21%
Signs, Striping, and Markings	23%	21%	18%	15%
Drainage	23%	19%	23%	19%
Ice and Snow Control	23%	19%	23%	24%
Rest Area Maintenance	11%	11%	9%	11%
Signal Maintenance	21%	13%	16%	10%
ITS Equipment Maintenance	45%	33%	45%	35%
Safety Feature Maintenance	13%	10%	10%	9%

State (Part 6, Question 1)

Environmental, Social, and Economic Area	Current Environmental Assessment Needs			nmental Assessment Needs
	Information	Decision Support	Information	Decision Support
Pavement Maintenance	22%	30%	22%	37%
Shoulder Maintenance	37%	44%	37%	52%
Bridge Maintenance	44%	44%	37%	48%
Landscaping	48%	33%	44%	37%
Other Vegetation Management	48%	44%	44%	52%
Signs, Striping, and Markings	33%	33%	30%	30%
Drainage	44%	41%	37%	44%
Ice and Snow Control	56%	48%	52%	59%
Rest Area Maintenance	26%	26%	22%	30%
Signal Maintenance	19%	11%	15%	7%
ITS Equipment Maintenance	30%	15%	26%	11%
Safety Feature Maintenance	22%	19%	22%	19%

MPO (Part 3, Question 1)

Environmental, Social, and	Current Enviro	nmental Assessment	Future Environmental Assessment		
Economic Area	1	Needs		Needs	
	Information	Decision Support	Information	Decision Support	
Pavement Maintenance	25%	23%	23%	15%	
Shoulder Maintenance	8%	6%	6%	4%	
Bridge Maintenance	21%	17%	13%	8%	
Landscaping	13%	6%	13%	4%	
Other Vegetation Management	9%	6%	9%	6%	
Signs, Striping, and Markings	17%	15%	11%	8%	
Drainage	11%	8%	15%	6%	
Ice and Snow Control	6%	4%	8%	6%	
Rest Area Maintenance	4%	4%	2%	2%	
Signal Maintenance	23%	13%	17%	11%	
ITS Equipment Maintenance	53%	42%	55%	47%	
Safety Feature Maintenance	8%	6%	4%	4%	

Information Technology Findings

<u>Please provide more information on systems that are in place today that either address or are beginning to address the requirements listed below</u> (Part 7, Question 1 State; Part 4, Question 1 MPO).

Overall, there was a relatively low response rate on this question. Users who did select system areas tended to enter multiple

Overall, there was a relatively low response rate on this question. Users who did select system areas tended to enter multiple systems for each; to avoid displaying multiple responses on each survey for an system area, the percentages calculated for each transportation lifecycle area were based only on the first response per system areas. These numbers should be regarded as a preliminary reflection of true system usage. It is suspected that these results under-represent actual system usage, as many respondents declined to provide data for this section.

The only truly universally reported system usage was for GIS, as has been reflected in earlier sections of the survey. States tended to report more system usage than MPOs, but both generally had response rates well below 50%.

Co		

Combine								
System	Plannin	Programmin	Project	O&M				
Data Exchange/Electronic Data	28%	20%	18%	8%				
Collaboration/Information	21%	15%	16%	10%				
Document	14%	11%	13%	10%				
Records	5%	5%	8%	1%				
Workflow	9%	8%	9%	4%				
Enterprise Application	13%	13%	13%	10%				
Business	5%	4%	4%	4%				
Reportin	9%	8%	9%	4%				
GIŚ	45%	30%	28%	10%				
Public	24%	14%	23%	6%				

State (Part 7,

Otato (i ait i)								
System	Plannin	Programmin	Project	O&M				
Data Exchange/Electronic Data	30%	19%	30%	19%				
Collaboration/Information	33%	33%	37%	26%				
Document	30%	26%	30%	30%				
Records	11%	11%	19%	4%				
Workflow	22%	19%	22%	11%				
Enterprise Application	26%	30%	30%	30%				
Business	15%	11%	11%	11%				
Reportin	19%	22%	26%	11%				
GIŚ	52	44%	44%	15%				
Public	33%	30%	41%	15%				

MPO (Part 4.

IIII O I dirt +;								
System	Plannin	Programmin	Project	O&M				
Data Exchange/Electronic Data	26%	21%	11%	2%				
Collaboration/Information	15%	6%	6%	2%				
Document	6%	4%	4%	0%				
Records	2%	2%	2%	0%				
Workflow	2%	2%	2%	0%				
Enterprise Application	6%	4%	4%	0%				
Business	0%	0%	0%	0%				
Reportin	4%	0%	0%	0%				
GIŜ	42%	23%	19%	8%				
Public	19%	6%	13%	2%				

Appendix C: Use Cases

CODE	USER	USE CASE A	USE CASE B	USE CASE C	USE CASE D
	General				
G1	Chief Administrative Officer	Participates in legislative hearing Responds to questions regarding environmental impacts of plans, programs, and major projects	Makes budget recommendation— Obtains answers to questions regarding politically sensitive environmental issues related to budget options	Makes major decisions on plans, programs, projects, operations, and maintenance – Uses information on environmental, social, and economic impacts to make decisions	Sets performance goals and objectives and monitors progress – Examines changes in performance based on transportation and environmental related outcome, output, and input measures
G2	Deputy Commissioners	Interact with constituents – Respond to transportation and environmental related issues or questions in person, by phone, by letter, or by e-mail	Interact with legislators – Respond to transportation and environmental related issues or questions at hearings, in meetings, by phone, by letter, or by e-mail.	Query project status – Determine if project is in planning, design or development stage and obtain information on environmental and other factors that may affect timely development and impacts of project	Help develop policy, plans, programs, and projects – Query information from a variety of sources (Executive Information System, reports) and help build support, remove barriers, increase benefits, reduce costs, and minimize adverse impacts
G3	Assistant CAO (e.g. Assistant Secretary)	Interacts with constituents - Responds to transportation and environmental related issues or questions in person, by phone or by letter, or by e-mail	Interacts with legislators - Responds to transportation and environmental related issues or questions in person, by phone, by letter, or by e-mail	Supports budget and program development – Draws on budget and program data to helps develop policy framework for budget including responsiveness to environmental issues	Helps address important urgent issues – Draws on real time data and regulatory information, compliance information, and analysis to responds to a wide variety of urgent problems including emergencies and contentious regulatory compliance and permit issues
G4	Elected Official	Drafts law – Interacts with department in person, by telephone, via letters, or by email on legislative proposals, including those with environmental ramifications.	Requests special study - Asks legislative research bureau to prepare a report on environmental related issue that requires departmental environmental data	Coordinates among government jurisdiction – Develops relationships, agreements, and partnerships among jurisdictions that require negotiation regarding environmental issues described in memos, reports, and databases.	Inquires on project status – Asks for information regarding project in his/her jurisdiction including status
G5	Public Interest Group/Industry Association	Advocates environmental positions – Communicates to DOT officials in person, by phone, by letter, e-mail and in public forums positions on various environmental issues, laws, and regulatory requirements.	Educates decision makers – Provides information and clarification in person, by phone by letter, by e-mail and in public forums regarding environmental impacts and impacts of environmental regulations in support of their positions.	Conducts analysis – Uses information from Department (e.g. Internet, published reports) and other sources to provide analysis in support of their positions.	

CODE	USER	USE CASE A	USE CASE B	USE CASE C	USE CASE D
G6	Citizen	Advocates environmental positions Communicates to DOT officials in person, by phone, by letter, e-mail and in public forums position on various environmental issues, laws, and regulatory requirements.	Reacts to planned or proposed projects in his/her back door — Seeks clarification regarding direct or indirect impacts and responds in person, by phone, by letter, e-mail or in public forums.	Accesses information – Uses the internet to obtain plans, programs, Environmental Impact Statements, and other information regarding transportation actions and their environmental, social and economic impacts.	Makes service requests – Using the phone or e-mail, requests a specific service (e.g. more timely snow removal, need for noise attenuation) or reports a problem such as a stop sign knocked down or a tree fallen in the road.
G7	State Engineer	Plan and implement Highway Program – Develop project planning, design and construction schedule including satisfaction of all environmental permit and regulatory requirements	Monitor progress in implementing highway program – Query status of projects including attainment of environmental permits and satisfaction of regulatory requirements	Oversee all project planning and design work – Approve all design manuals and procedures, including those pertaining to design features that affect the environment. Address major planning and design issues that affect environmental, social, and economic impacts, enhancement and mitigation.	Oversee contracting for construction, reconstruction, rehabilitation, and restoration projects – Approve all environmental related contract clauses.
G8	District Director	Interacts with constituents - Responds to transportation and environmental related issues or questions in person, in meetings, hearings, by phone, by letter, or by e-mail	Develops district element of statewide plans – Provides input regarding district elements of statewide strategic, policy, system, modal or other plans by taking into account existing and planned facilities, public and industry input, and environmental issues.	Develops district element of statewide programs – Retrieves previous year district program from database and refines it based on department direction, taking into account performance goals and objectives, including environmental performance targets.	Responsible for operations and maintenance in districts – Uses real time traffic, fleet, environmental (ozone alerts) and weather data to help manage daily operations. Also collects feature inventory, condition, and environmental related data to support maintenance and operations.
G9	Head, Pavement Management	Develops, refines, and runs the Pavement Management System – Analyzes short, mid and long term network level strategies for pavement management, some of which have environmental ramifications (e.g. recycling and reuse of waste materials, drainage)	Helps develop pavement preservation program – Analyzes effect of different program levels and pavement treatments on system preservation and other issues including environmental (e.g. recycling and reuse of waste materials, drainage). Basis for many preservation projects included in the STIP, which is subject to air quality conformity analysis.	Provides input to analysis pavement preservation actions – Draws information from the Pavement Management System, GIS, roadway feature and condition inventory, and other sources to provide input for project level pavement preservation actions.	Prepares presentation materials on pavement for top management – Draws on PMS/GIS to prepare maps showing pavement condition (poor, fair, good) for presentation to legislators, top management, and attendees of meetings and hearings.

CODE	USER	USE CASE A	USE CASE B	USE CASE C	USE CASE D
G10	State Bridge Engineer	Prepares bridge program— Develops bridge program using a variety of inputs including results from a bridge management system. Considers environmental impacts and protection costs in program development. Basis for bridge projects that are included in the STIP.	Bridge Project Development – Responsible for design, construction, and rehabilitation of structures, including obtaining water quality permits and mitigating environmental impacts.	Bridge Maintenance – Oversees key elements of bridge maintenance program including lead paint removal and repainting.	Develops bridge environmental mitigation program – Helps develop program for mitigation of adverse environmental effects of bridge work including lead paint removal, preservation of historic bridges, and avoiding adverse water quality impacts.
G11	Materials Research Engineer	Develops specifications for pavements and bridges – Conducts research and analysis, including assessment of environmental impacts, to support development of method and material specifications, including recycled and reused materials.	Performs assessment of materials performance – Accesses data base regarding historical field performance of different types of materials, including effects external factors (w	Design experiments to test pavement performance – Develops and implements experimental designs to take into account important factors (weather, terrain, environment, pavement treatment) to assess pavement performance.	
G12	Head of Modal Bureau (e.g. rail, air, transit, ports and waterways)	Develops modal plan – Defines and analyzes alternative plans, draws on bureau data, GIS and other sources for information, and exercises transportation planning and environmental simulation models.	Develops modal program – Iteratively develops recommended program size and composition, possibly involving analysis of program options, by drawing on program data in a database.	Develops modal projects – Defines and analyzes alternative project concepts, possibly as a part of major investment study and EIS, by drawing on GIS and exercising transportation and environmental simulation models.	Support modal operations and maintenance
G13	Chief of Environmental Management Office	Participates in regulatory compliance determinations – Draws on document database and other sources to compare planning activities with regional, state and federal planning and environmental requirements	Approves state policy, procedures and guidance – Signs policy manuals, policies and procedures, and guidance documents concerning environmental analysis and management at the planning level.	Participates in scoping and tiering discussions with environmental agencies – Helps the department obtain agreement with environmental and regulatory agencies regarding the scope and detail of transportation plans and how the analysis will tier to lower-level program, project, and O&M analysis.	Approves all environmental related clauses in department contracts
G14	Outside Environmental Agency Official (U.S. EPA, state environmental agency)	Monitors compliance with laws and regulations – Accesses information (by Internet, e-mail, regular mail, etc., in person) on transportation department plans, programs, projects, operations and maintenance, including environmental performance measures (pollution concentrations, emissions) to determine compliance with laws and regulations.	Represents environmental interests and policy from federal or statewide point of view – Communicates by letter, e-mail, in person, or in meetings, issues that the agency is responsible for addressing under its mission.	Participates in scoping and tiering discussions with environmental agencies – Helps the department obtain agreement with environmental and regulatory agencies regarding the scope and detail of transportation plans and how the analysis will tier to lower-level program, project, and O&M analysis.	Obtains input from transportation agencies on proposed environmental regulations that may have an impact on transportation plans, programs, projects, operations, and maintenance – Receives from transportation agencies suggestions and comments in the form of letters, reports, e-mail, etc. regarding proposed laws and regulations.

CODE	USER	USE CASE A	USE CASE B	USE CASE C	USE CASE D
G15	Environmental, Social or Economic Analyst (inhouse)	Analyzes alternative plans, programs, projects, and operations or maintenance actions — Accesses information from various databases, Internet, Intranet, GIS, document management system, etc., to use as input for conducting analysis. Also exercises appropriate simulation models (air quality, noise, water quality, land use) and related management systems (e.g. ITS Deployment Analysis System, Bridge Management System, Intermodal Management System) to obtain predicted transportation and environmental impacts.	Makes presentations on environmental, social, and economic impacts of specific projects.	Analyzes direct and indirect (secondary) as well as cumulative impacts – Accesses GIS and databases regarding impacts, uses spreadsheets or other software to sum up impacts to obtain measures of cumulative effects, and uses various qualitative and quantitative analytic procedures and models to asses indirect and secondary impacts.	
G16	Environmental, Social or Economic Analyst (consultant)	Analyzes alternative plans, programs, projects, and operations or maintenance actions — Given password authorization, accesses through the Internet information from various department databases, GIS, document management system, etc., to use as input for conducting analysis. Also exercises appropriate simulation models (air quality, noise, water quality, land use) and related management systems (e.g. ITS Deployment Analysis System, Bridge Management System, Intermodal Management System) to obtain predicted transportation and environmental impacts.	Makes presentations on environmental, social, and economic impacts of specific projects.	Analyzes direct and indirect (secondary) as well as cumulative impacts – Given password authorization, accesses though the Internet GIS and databases regarding impacts. Uses spreadsheets or other software to sum up impacts to obtain measures of cumulative effects, and uses various qualitative and quantitative analytic procedures and models to asses indirect and secondary impacts.	

CODE	USER	USE CASE A	USE CASE B	USE CASE C	USE CASE D
	Planning				
PN1	Planning Director, Executive Director of MPO	Prepares Plans – Responsible for preparing various types of plans (policy, system, long range, strategic, corridor modal) that require some general and/or detailed environmental analysis of options and draws upon departmental data in GIS and other databases.	Helps manage conformity analysis for Long Range Plan – Provides transportation planning inputs to conformity analysis of Long Range Plan with State Implementation Plan for attainment of ambient air quality standards in non-attainment areas.	Participates in public meetings and hearings – Draws on transportation and environmental information in GIS and other sources to respond to questions from citizens, businesses, public interest groups and others regarding environmental impacts of alternatives.	Informs top management and elected officials on plan options – Draws from information in GIS and other sources regarding environmental and other effects of planning alternatives.
PN2	Environmental Planner	Helps Prepare Environmental Impact Statements and Major Investment Studies, Pollution Prevention Plans, NPDES Permit Compliance Plans – Writes and updates studies based on latest definition of alternatives, data availability, and analysis	Analyzes alternatives - Accesses thematic and other data in GIS and runs environmental simulation models that require transportation inputs.	Searches information regarding regulatory compliance Accesses information in databases and on Internet regarding laws, regulations, permits, and compliance	Participates in public hearings meetings – Provides responses to participants based on information in Environmental Impact Statement, Environmental Assessment, , GIS or other information source or database.
PN3	General Planner	Accesses data in GIS – Obtains information from thematic maps stored in GIS data base	Runs simulation models – Uses a variety of transportation simulation models, some containing modules for estimating emissions. Also uses environmental, economic and other simulation models to determine impacts based upon transportation inputs.	Selects and applies performance measures – For performance based planning, identifies measures of value added (benefit/cost), environmental and other outcomes and outputs as well as various inputs used. Also helps define performance targets such as levels-of-service or environmental targets.	Analyzes alternatives – Uses GIS to define options that minimize adverse environmental impacts and enhance benefits.
PN4	Modal Planner	Prepares modal plan – Helps prepare modal system plan or operations plan, including environmental impacts, by using GIS to define options and make a recommendation that minimizes adverse environmental impacts and enhances benefits.	Accesses data in GIS – Obtains information from thematic maps stored in GIS data base	Runs simulation models – Uses a variety of transportation simulation model some containing modules for estimating emissions. Also runs uses environmental, economic and other simulation models to determine impacts based upon transportation inputs.	Selects and applies performance measures – For performance based planning, identifies measures of value added (benefit/cost), environmental and other outcomes and outputs as well as various inputs used. Also helps define performance targets such as levels-of-service or environmental targets.
PN5	Intermodal Planner	Prepares Intermodal Plan – Uses GIS to identify interconnections among modes and features that affect capacity, throughput, and environmental impacts.	Exercises simulation models – Applies network simulation models to determine effect of improvements to modal interconnections on transportation performance and the environment.	Prepares presentation materials – Develops electronic slide presentations for top management and public hearings that describe key options and their effect on transportation performance and the environment.	Communicates Intermodal Plan to industry representatives – By mail and e-mail, in meetings and public forums communicates planned directions, policies, and actions and transportation and environmental impacts to industry representatives.

CODE	USER	USE CASE A	USE CASE B	USE CASE C	USE CASE D
PN6	Chief of Right-of- Way	Views information on ROW usage Consults database for information regarding current and planned uses of existing rights of way as well as rights of way that will be acquired in the future.	Accesses contracts and agreements regarding use of public rights of way – Accesses document data base regarding leases, easements, licenses, franchises or other arrangements granting access to public rights-of-way to public utilities, telecommunications companies, pipelines, railroads, etc.	Manages relocation of residences and businesses in future transportation rights-of-way. Accesses GIS and other data for information on property values, and status of property to be acquired or sold as well as correspondence with affected residents and businesses.	
	Programming				
PG1	Director of Budget and Finance	Prepares budget options – Assesses the effect of alternative funding levels on program delivery by accessing information on composition and impacts of various transportation programs.	Analyzes sources of revenues – Revenue sources may include such actions as value (congestion) pricing and emissions testing which will have impacts on the environment.	Allocates approved budget – Allocations will go to program areas that will have specific environmental, social, and economic impacts.	
PG2	Manager of Program Development	Analyzes program recommendations – Assess packages of packages and specific programs of key managers throughout the department and develops a recommended program and budget for approval of top management	Prepares Transportation Improvement Program (STIP) – Accesses database containing all program categories and all projects or activities within each program area and compiles a program plan listing each project or activity, location, cost, funding sources, and implementation schedule, status, and other data (environmental, permit requirements, public involvement)	Participates in conformity determination – Provides input into the determination of conformity of the STIP with the State Implementation Plan (SIP) for attainment of National Ambient Air Quality Standards for non-attainment areas.	Participates in scoping and tiering meetings – Helps define how environmental analysis will tier from program level evaluation to project, maintenance, or operations level. May requires access to program and project level environmental analysis.
PG3	Program Managers	Develop program recommendations – Compile packages of projects or activities within a specific program area, assess program options including environmental effects and prepare recommendation for incorporation in overall department program and budget. Program detail includes a listing of each project or activity, location, funding sources, schedule, and status including if EIS completed.	Access information on program composition – Consult database containing list of projects or activities in program, including activities that affect the environment or are a consequence of environmental regulations.		

CODE	User	USE CASE A	USE CASE B	USE CASE C	USE CASE D
	Project Development				
PJ1	Planning Engineer	Participates in scoping meetings – Accesses digital photographs, GIS and other documents pertinent to discussion with other agencies regarding scoping process.	Helps prepares Corridor or Major Investment Study – Draws on GIS and other transportation and environmental data to identify alternatives and uses output of transportation and environmental simulation models to analyze alternatives, as well as performs benefit-cost analysis of options.	Helps prepare Environmental Impact Statement Draws on GIS and other transportation and environmental data to identify alternatives and uses output of transportation and environmental simulation models to analyze alternatives, as well as performs benefit-cost analysis of options.	Accesses information on project status – Draws on GIS, document management system, project tracking system, preconstruction management system, and/or construction management system to obtain information about current project status including phase of development, status regarding obtaining permits, and agreements with environmental agencies regarding planned mitigation actions.
PJ2	Design Engineer	Prepares project design – Uses Computer Aided Design and Drafting to access, modify, and store plan sheets, photogrammetry, and specifications.	Participates in Public meetings or hearings – Draws on GIS, data bases, digital photographs, and impact analysis to communicate design features and impacts of alternatives to affected citizens, businesses, and public interest groups	Often serves as project manager responsible for alternatives analysis, EIS development, etc.	
PJ3	Consultant Designer	Prepares project design – Uses Computer Aided Design and Drafting to access, modify, and store plan sheets, photogrammetry, and specifications.	Participates in Public meetings or hearings – Draws on GIS, data bases, digital photographs, and impact analysis to communicate design features and impacts of alternatives to affected citizens, businesses, and public interest groups	Helps analyze alternatives and prepare EIS	
PJ4	Project Engineer	Manages project development Accesses information on project schedule, expenditures, status, design, environmental, social, and economic impacts, agreements, correspondence and other related information.	Participates in Public meetings or hearings – Draws on GIS, data bases, digital photographs, and impact analysis to communicate design features and impacts of alternatives to affected citizens, businesses, and public interest groups.		

CODE	USER	USE CASE A	USE CASE B	USE CASE C	USE CASE D
PJ5	Project Inspectors	Inspects projects as they are built Accesses construction management system with bid items and fills out daily inspector reports, as well as ensures compliance with permit requirements and OSHA regulations.			
	Operations				
O1	Chief of Operations	Has overall responsibility for traffic operations – Uses information, including environmental data, to establish policies and business processes for managing operations.	Oversees development of plan and program recommendations for operations – Uses information on traffic, freeway and arterial signal management, transit performance, incident response, emergency management, and Intelligent Transportation Systems in order to analyze and develop plan and program recommendations.	Accesses information on hazardous waste transportation – Able to access information on historical and current (including real time) information regarding hazardous waste transportation. May works with local agencies as a part of Operations Respond which enables emergency response teams to view in real time data on the contents of railroad cars, including hazardous materials.	Uses real time information to respond to incidents and emergencies Accesses information on status of incidents from CCTV, traffic sensors, Road and Weather Information Systems (RWIS), environmental sensors, GIS databases, and Automated Vehicle Identification Systems.
O2	Traffic/Systems Engineer	Evaluates traffic signal warrants – Accesses information on traffic volumes, capacity, and environmental hot-spot data to determine if traffic signals are needed and if there is a need to mitigate air quality hot spots.	Designs and implements ITS – Uses systems design tools and simulation models to design ITS systems to improve transportation capacity utilization and reduce emissions.	Oversees traffic signal installation, timing, and upgrades — Accesses document management system and traffic signal management system to obtain plan sheets and controller specifications in order to install and time signals so as to maximize throughout put and minimize hot spot problems.	
О3	Traffic Operations Center Manager	Disseminates information on traffic conditions – Accesses real time information on traffic and environmental conditions (e.g. ozone levels) and communicates to the public through various channels (Internet, variable message signs, highway advisory radio, kiosks, ISPs, radio & TV broadcasters)	Helps manage incident response – Plays key role in dispatching safety service vehicles and public safety officials to respond to incidents and emergencies, and assesses presence and response to hazardous spills.		

CODE	USER	USE CASE A	USE CASE B	USE CASE C	USE CASE D
	Maintenance				
M1	State Maintenance Engineer	Develops recommended statewide budget, program, annual work plan – Works with maintenance planner in headquarters and districts to compile recommended program, budget, and annual work plan using a Maintenance Management System, historical funding levels, and other inputs including Bridge Management System, Pavement Management System, and changes in maintenance practices required by environmental regulations or being implemented under a philosophy of environmental stewardship.	Establishes key environmental policy issues related to maintenance – Approves policies and procedures concerning environmental issues related to maintenance, possibly including manual on good or best practices.	Makes broad decisions of statewide consequence regarding maintenance work methods, occupational safety, and environmental protection and enhancement – Approves standard work methods for different types of maintenance, including types of labor, equipment and material will be used, and occupational safety and environmental protection and enhancement procedures.	Plays key role in establishing maintenance performance measures and monitoring achievement of targets— Establishes customer-oriented outcome measures (levels of service), output measures, and measures of resource usage, including environmental related measures (e.g. tons of salt applied, salt concentration along roadsides).
M2	District Maintenance Engineer	Develops recommended district maintenance budget, program, annual work plan – Works with maintenance planner in headquarters and districts to compile recommended program, budget, and annual work plan using a Maintenance Management System, historical funding levels, and other inputs including Bridge Management System, Pavement Management System, Pavement Management System, and changes in maintenance practices required by environmental regulations or being implemented under a philosophy of environmental stewardship.	Interacts with citizens and business regarding district maintenance issues – In person, in meetings, by phone, by letter, and by e-mail addresses a broad range of maintenance issues, including environmental concerns.	Monitors attainment of level-of service goals for the district and the difference between planned and completed – Keeps an eye on district performance measures regarding levels of service, condition of maintenance assets, and any environmental related performance measures. Also periodically reviews reports from the Maintenance Management System to identify performance and expenditure problems including those related to environmental issues (e.g. effect of higher-cost, environmental friendly materials on budget balances).	Ensures compliance with environmental regulations for maintenance shops – Enforces compliance with for handling of used oil, spills, wash water, storage of salt, etc. in maintenance facilities throughout the District.
МЗ	County Engineer	Interacts with constituents – Respond to transportation and environmental related issues or questions in person, by phone, by letter, or by e-mail	Interacts with County Board – Responds to transportation and environmental related issues or questions at hearings, in meetings, by phone, by letter, or by e-mail.	Queries information on roadway condition and performance measures— Accesses data base to determine condition of pavements, bridges, pavements and maintenance features, including landscaping and other roadside vegetation.	Develops maintenance element of county policy, plans, and programs – Queries information from a variety of sources (Executive Information System, reports) and helps build support, remove barriers, increase benefits, reduce costs, and minimize adverse impacts

CODE	USER	USE CASE A	USE CASE B	USE CASE C	USE CASE D
M4	Area/Garage Maintenance Engineer	Develops recommended area or garage-level maintenance budget, program, and annual work plan – Works with maintenance planners in headquarters and district to compile recommended program, budget, and annual work plan using a Maintenance Management System, historical funding levels, and other inputs, including changes in maintenance practices required by environmental regulations or being implemented under a philosophy of environmental stewardship.	Interacts with citizens and business regarding district maintenance issues – In person, in meetings, by phone, by letter, and by e-mail addresses a broad range of maintenance issues, including environmental concerns.	Monitors attainment of level-of service goals for the area or the garage and the difference between planned and completed – Keeps an eye on district performance measures regarding levels of service, condition of maintenance assets, and any environmental related performance measures. Also periodically reviews reports from the Maintenance Management System to identify performance and expenditure problems, including those related to environmental issues (e.g. effect of higher-cost, environmental friendly materials on budget balances).	Ensures compliance with environmental regulations for maintenance shops – Enforces compliance with for handling of used oil, spills, wash water, storage of salt, etc. in maintenance facilities throughout the area or in a specific garage.
M5	Superintendent	Plans work and schedules crew daily – Identifies candidate work in Maintenance Management System, in Customer Hot Line and other sources and prepares monthly, bi-weekly and weekly schedules of maintenance activities for crews, including activities that require attention to environmental issues. On a daily basis assigns crews to specific activities at specific locations and identifies key environmental related issues that need to be addressed (e.g. preventing erosion and runoff into streams)	Dispatches crews to address urgent problems – In response to urgent service requests logged in customer hot-line data base, dispatches labor, equipment and material to address problem, which may requiring addressing environmental issues (e.g. spills, removal and disposal of fallen trees).	Patrols roads and inspects work – Identifies conditions and problems that need to be addressed, including environmental related issues, and records them for future reference and action.	Helps manage snow and ice control operations – Ensures that anti-icing and deicing materials are loaded properly into trucks and spreaders, makes sure spreaders are calibrated properly to control placement chemicals and sand, and monitors progress in fighting storm, minimizing impact on the environment, and cleaning up.
M6	Crew Leader	Assembles needed equipment and material for work – Makes sure the crew has vehicles, equipment, material, and other items needed for work, occasionally including Material Safety Data Sheets, for herbicides and other chemicals.	Supervises and performs various maintenance activities – Leads the crew in such activities as joint and crack sealing, ditch cleaning, trimming vegetation, cleaning bridge decks, patching potholes, rest area maintenance. Work may involve protecting or enhancing the environment and may require best environmental management practices.	Completes Daily Work Report – Fills out and submits a report for electronic processing that includes types of activities performed, date and location of work, quantity of work accomplished, resources used, and comments regarding any important issues, including environmental related ones.	

CODE	USER	USE CASE A	USE CASE B	USE CASE C	USE CASE D
M7	Shop Manager	Ensures occupational safety in garages – Makes available to shop employees policies and procedures necessary to protect workers safety and health.	Oversees vehicle and equipment maintenance and cleaning — Ensures that oil water separators, drains, berms, and other devices for preventing water pollution are in good working order, sometimes requiring access to documents that provide specifications and maintenance procedures.	Oversees storage and handling of materials – Makes sure used oil and other materials are properly stored and that any hazardous wastes are transferred and disposed of properly in accordance with regulations concerning quantities of waste generated. Also responsible for documentation regarding all hazardous waste materials.	Ensures shop practices are in compliance with permits, plans and BMPs — As a result of side audits, or pollution prevention plans, ensures shop is in compliance with permits and approved practices.
M8	Mechanic	Repairs Vehicles – Accesses manuals and uses equipment to keep vehicles in good repair and operating condition, including minimizing emissions.	Handles used oil – Follows procedures posted on walls, in manuals and on computer for safe handling of used oil and proper disposal in order to protect the environment.		
М9	Snow Plow/ Spreader Operator	Applies anti-icing materials – Adjusts spreader so as to place chemicals in a manner that they most help prevent the build-up of ice while minimizing effects on vegetation, and streams, and other sensitive areas along side roads.	Reports position, progress and problems during winter event – Using special mobile radio, cell phone, Automated Vehicle Identification System, or some combination reports on progress fighting ice and snow, including any environmental related issue (e.g. difficulty placing salt-contaminated snow far enough away from stream or body of water)		
M10	Maintenance Contractor – Chief Engineer	Monitors progress in achieving performance specifications – Accesses data from inspectors regarding degree level-of-service goals or other outcome measures are being achieved.			
M11	Maintenance Contractor – Crew Leader	Assembles needed equipment and material for work – Makes sure the crew has vehicles, equipment, material, and other items needed for work, occasionally including Material Safety Data Sheets, for herbicides and other chemicals.	Supervises and performs various maintenance activities – Leads the crew in such activities as joint and crack sealing, ditch cleaning, trimming vegetation, cleaning bridge decks, patching potholes, rest area maintenance. Work may involve protecting or enhancing the environment and may require best environmental management practices.	Completes Daily Work Report – Fills out and submits a report for electronic processing that includes types of activities performed, date and location of work, quantity of work accomplished, resources used, and comments regarding any important issues, including environmental related ones.	

Appendix D: Best Practices

A key task we conducted was to synthesize a best practices model for an EIM&DSS. This was accomplished by examining a variety of environmental related information management systems and a variety of transportation, environmental, and other decision support systems. Each one was evaluated according to different aspects of six criteria. Each aspect of the six criteria was scored on the following scale:

- Not applicable 0
- Does not meet 1
- Partially meets 2
- Meets 3
- Exceeds 4
- Outstanding 5.

The Best Practices model was developed by taking the qualitative descriptions of all the aspects that received a score of 4 or 5 and combining them into a single idealized EIM&DSS. The following is a list of aspects that were evaluated for each of six criteria.

1. Transportation

- Accounts for all passenger modes
- Accounts for all freight modes
- · Responsive to planner's needs
- · Aids in making program decisions
- Supports project level decisions
- Useful to maintenance decisions
- Useful for operations decisions.

2. Environment

- Useful to environmental agencies
- Displays relevant legislation and regulations
- Displays proposed legislation and regulations
- Addresses major environmental areas
- · Accounts for environmental compliance and permits
- Displays schedule and permitting status.

3. Decision Support

- Promotes knowledge sharing
- Supports alternative selection
- Conforms to ISO 9000 or ISO 14001 standards.

4. Programs

- Supports mission strategic objectives
- Provides performance metrics
- · Stores and retrieves citizens comments.

5. IT Features

- Accessible
- Flexible User Interface
- Promotes knowledge sharing
- Useful output data
- Provides current and timely data
- Reliable data quality.

6. IT Factors

- · Supports linear coordinate and reference conversion
- Incorporates GIS
- Uses relational or object/relational databases
- Supports Online Analytical Processing (OLAP)
- Stores multimedia information
- Supports connection with online databases.
 Systems Surveyed for Best Practices

Table 4-19 below summarizes the systems surveyed for best practices.

Table 0-1: Systems Surveyed for Best Practices

System	Abbreviation	Description
Categorical Exclusion Expert System	CEE	CEE is a software application developed for the Pennsylvania Department of Transportation as a test bed for the use of expert systems in the environmental approval process. Eventually PennDOT wishes to develop expert system applications for the majority of PennDOT's process related handbooks and manuals. Goals of the CEE expert system include improve the quality of CEE analyses, standardize CEE forms for NEPA documentation, streamline the environmental clearance effort, share available data, enhance coordination with partners, reduce time/effort/cost and integrate internal PennDOT functions (planning, funding, PM, QA/AC). Key features include on-line approvals, on-line manuals, data validation with error notification, online help system, links to other agency databases and websites, electronic submission and approval, webbased and stand-alone functionality, and finally portability. Eventually the system will be extended to other approvals (EA, EIS), state and federal permit processes, and other project approvals, such as Section 4(f).
Comprehensive	CERCLIS	CERCLIS is a client/server application that maintains an inventory of potentially
Environmental Response, Compensation, and Liability Information System		uncontrolled hazardous waste sites. It covers the lifecycle of site activities, from discovery through investigation, clean up, and close out. It tracks multiple parties' activities, tracks enforcement actions, and financial expenditures. It plays an important role in tracking progress at individual sites, as well as rolling up data to evaluate program efficacy.
Strategic	SEMP	SEMP is Pennsylvania statewide environmental management program that that
Environmental Management Program		addresses over 500 facilities, road planning construction and maintenance; aviation services, planning and safety; rail, freight, ports, and waterways; driver licensing and vehicle inspection; and rest area and welcome center facilities. SEMP is an integrated approach to PennDOT environmental management that fulfills the Governor's and DOT Secretary's commitment to move beyond environmental compliance. SEMP helps focus interest on the ISO 14001EMS environmental standard with its commitment to compliance, pollution prevention, and continuous improvement, leading to EMS goals of greater efficiency and effectiveness. SEMP has scoured all functional areas of PennDOT for environmental aspects of activities, products, and services and has identified 10,000 of them. A key issue is establishing significance and priorities of key aspects. An Environmental Action Guide has been prepared that identifies over 100 actions directed at SEMP objectives, SEMP will develop model EMS procedures that form the cornerstone of SEMP as well as provide the "guidebook" to implementation. SEMP includes flow charts for implementing each section of the EMS, step-by-step instructions that can be easily transferred into a facility procedures, software based worksheets, checklists and templates, and selected standard Level I and II procedures. SEMP also provides for establishment and rollout of pollution prevention (P2) and environmental enhancement (E2) procedures.
Lockheed Martin Environmental Management System	Lockheed EMS	Lockheed Martin has implemented an environmental, health and safety management system following the ISO 14001 architecture. The EHS management system is a catalyst to improve efficiency and productivity of Lockheed Martin's business operations at all its sites throughout the world including its \$8 billion per year electronics manufacturing facilities. Objectives include being proactive instead of reactive, exercising due diligence in regulatory compliance, and reducing emissions, chemicals, waste, and the number and scope of environmental permits. Lockheed Martin uses the standard ISO 14001 framework and tool kit, which includes policy development, planning, implementation operations, monitoring and management review. Setting performance targets, gap analysis, pollution prevention plans, facilities site audits, reporting and monitoring, and risk analysis are an integral part of the EMS. Consistent with corporate philosophy, resources are allocated in the EHS management system in accordance with risk. Management has sought to infuse an ethos of environmental sensitivity throughout the Corporation expecting significant benefits to result. Lockheed relies mainly upon internal self assessment audits, but also uses external audits by ISO 14001 examiners of the overall EMS process.

System	Abbreviation	Description
Transport Canada Environmental Management System	Canada EMS	Transport Canada is implementing an ISO 14001 Environmental Management System. An implementation manual indicates the system addresses environmental policy, environmental aspects, objectives and targets, environmental management programs, responsibility and authority, a reporting system, management review, legal requirements, codes of practice, agreements, and EMS documentation. The EMS addresses a number of main environmental areas including air emissions, noise emissions, waste water discharges, waste disposal, non-hazardous waste, hazardous waste, hazardous materials handling, ozone depleting substances, PCBs, storage tanks, contaminated land management, building maintenance and construction, maintenance of equipment, fleet management, spills and emergency response. The EMS also explicitly addresses purchasing, contractors, environmental assessments, letters patent, lease agreements, property transfers, environmental baseline study, monitoring and inspection programs, self inspections, compliance audits, EMS audits, non-conformance and corrective action, training, awareness, communications, records, and document control.
Bentley Systems product continuum	Bentley	Bentley Systems provides a suite of tightly integrated computer aided design, drafting, management and operations tools for the engineering/Construction/Operations (E/C/O) industry. The core of its technology is Microstation CAD software which 47 of the 50 state DOTS use as their standard engineering automation environment. Microstation is part of an integrated set of products intended to support collaborative engineering and operations management over the Internet. The latest version of Bentley Systems software consists of Java software components that encapsulate both form and function, and can be used for design, workflow management and integration, as well as operations management. Bentley's System's architecture provides for sharing of components rather than files. Component objects are intended to support collaborative and concurrent design. For example, each distinct object on a design can be treated as a separate component that can be acted upon by a designer or engineer. As a result it is possible to work on specific elements of a drawing independently of the larger drawing. Bentley Systems' approach is further facilitated by wrapping engineering data and information in an XML format, aecXML, developed under the aegis of the International Alliance for Interoperability. As a result two companies with different design and engineering can easily exchange project data. Bentley systems offers Microstation in three different configurations. One allows the creation and analysis of spatial data, in combination with non-graphical data, to be presented in maps as thematic layers. This configuration also allows the creation of topology and data cleanup.
Mitigation Commitment Tracking System	MCTS	The Mitigation Commitment Tracking System (MCTS) provides a method of tracking the mitigation commitments resulting from the NEPA process and any required changes as the project proceeds through the final design process and construction. Mitigation commitments tracked with this system are generally defined during the NEPA Phase activities and may encompass the following: Historic Structures Recordation; Historic Structure Landscaping Plans; Phase II/III Archaeology Testing; Wetland Impact Minimization and Mitigation Strategies; Acid Mine Drainage Water-Quality Testing And Treatment; Stream Protection and Enhancements; Hazardous Wase Testing and Remediation; Gas Well Capping; Pennsylvania Utility Commission Application and Approval for Railroad Crossing; Mitigation of Culverted Stream Length; Congestion Management Strategies; Other Mitigation Required in Remote Locations not Adjacent to or within the Project Right-Of-Way.
Expanded EIS Right-Of-Way Tracking System	EWRTS	The Expanded EIS Right-Of-Way Tracking System tabulates additional parcels of land outside the EIS right-of-way needed to accommodate design features that were not fully developed during the NEPA Phase. Field surveys determine the presence of environmental resources that are entered in the tables and identified by the parcel's station and offset, the resource investigated, the date cleared, and any additional action required to resolve an issue. The tracking tables provided a means to efficiently evaluate the resulting environmental impacts for the projects and assess the applicability of the mitigation commitments as defined in the FEIS and incorporated any needed refinements into the final design plans.
Environmental Impact Tracking System	EITS	The Environmental Impact Tracking System (EITS) identifies the individual resources identified during the NEPA process and the associated impacts. The EITS would then report any changes in impacts to the individual environmental resources that may occur during the pre-final and final design of the project. The EITS would also act as an informative tool for the design team that identifies the sensitive environmental resources by location in order to avoid and minimize impacts. The environmental resources tracked by the EITS would include: Perennial Streams; Wetlands; Productive Agriculture Lands; Section 4(F) Properties; Hazardous Waste Sites; and Residential and Business Displacements.

System	Abbreviation	Description
Pennsylvania Air Quality Off-Network Estimator	PAQONE	PAQONE is windows-based tool that was developed for the purpose of analyzing Transportation Control Measures (TCM) or similar types of projects that are generally not addressed within a traditional 4-step network based travel demand modeling system. Applications of PAQONE include air quality conformity determinations, Congestion Mitigation and Air Quality (CMAQ) funding and prioritization, incorporation of TCMs in State Implementation Plans, and project analysis and alternatives refinement. PAQONE can be customized to state and local needs, runs the MOBILE emissions model for every project analyzed, can store thousands of projects and group projects for joint analysis, and uses local planning assumptions and default data. An important feature of PAQONE is that it has a scenario builder that analyzes multiple scenarios containing various project combinations. The user can also analyze different project scopes and obtain a report of the impacts of two alternatives displayed side-by-side in one report.
E-MAIL	E-MAIL	E-MAIL, developed for regional applications in Europe, is a distributed planning and environmental analysis environment that can address a broad range of issues such as demographics, water quality management, waste management, urbanization, and sustainable development. It uses a web interface and a data warehouse plus ISO standards for open distributed systems (ISO/ODP10746 and ISO TC211) that allows users to compile and display on the fly geo data and other information stored on a wide variety of different systems (UNIX, mainframe, PC). The key to allowing a user to access geo-spatial and other information from various sources is a catalogue of metadata. E-MAIL attempts to overcome a number of fundamental problems including need for data interchange standards for Environmental Management Systems, heterogeneity of data, and existence of diverse legacy systems.
Pittsburgh International Airport Environmental Management System	Pittsburgh AEM	The Pittsburgh International Airport developed an EMS which focuses on airport operations, the management of environmental liabilities based on economic analysis, documented business processes, and developing and sharing information on best management practices (BMPs). The system includes a compilation of information on potential costs and liabilities concerning different aspects of airport operations. Net environmental costs are calculated as the present value of the sum of annual expected environmental costs plus environmental liabilities less environmental related revenue enhancement capabilities. Priorities are established by arraying in a matrix the expected costs (low, medium, high) versus management's ability to influence them (none, moderate, high). Business processes associated with different types of airport operations and environmental issues are mapped with attractive graphics and text describing best practices. These process maps with best practice information were converted to HTML to allow easy sharing of information by using the Internet and a web browser.
ITS Deployment Analysis System	IDAS	IDAS was developed to provide benefit-cost and other performance metrics regarding implementation of various types of Intelligent Transportation Systems. IDAS permits the evaluation of 60 different ITS actions, alone or in combination, on a regional transportation network. IDAS is used to identify where on the network different ITS actions will occur and then it provides estimates of benefits, costs, air and noise emissions, and energy consumption. IDAS is intended to be used in conjunction with standard 4-step regional planning models which involve trip generation (based on land use, population, and economic factors), distribution (assigning trips between origins and destinations usually based on a gravity model), modal split (using logit or other types of models to predict the fraction of trips of using different forms of transportation), and assignment (allocating trips to specific routes). Outputs of network equilibrium calculations are used as input into IDAS. IDAS includes capabilities for assessing the effects of changes in mode split and departures by time of day.
International Trade Data System	ITDS	The purpose of ITDS is to serve as a central clearing house and repository for trade data for all involved Federal agencies such as the Customs Service, FDA, EPA, USDA. ITDS supports day-to-day operations for organizations involved in regulating cross-border trade. ITDS will serve as the focal point for distributing information on prospective trades to all interested Agencies to consolidate their responses and present them to customs officers to aid in deciding whether goods will cross the border. In the past, brokers and importers had to contact all trade regulating agencies individually; ITDS will make the entry process much more efficient by consolidating activities. ITDS is the repository for all trade information and will eventually serve as a data warehouse for an estimated 104 stakeholder agencies with interests in trade data. Among these agencies are numerous environmental regulatory agencies.

System	Abbreviation	Description
Caltrans Intermodal Management System	Caltrans	The California Department of Transportation (Caltrans) has developed an Intermodal Management System (IMS) that is able to analyze the effects of different investment strategies, bottlenecks, demand side actions, capacity improvements, and selected environmental impacts regarding all principal forms of passenger and freight transportation that are part of the multimodal/intermodal transport system in California. The system relies on Oracle Transportation Manager as a backbone that provides linear referencing and also interfaces with a Geographic Information System. A multimodal transportation network with intermodal connections, such as train, air, bus, and freight terminals and distribution facilities is defined within the IMS. The system interfaces with Mobile 5 Emissions model and can be used among other things, to assess the effects of different transportation improvements on air pollution emissions. It also is used to assess changes in energy consumption. The IMS also includes among its outputs various performance measures including benefits and costs of various improvements.
Highway Economic	HERS	HERS is a simulation model used by the Federal Highway Administration for conducting
Requirements System		benefit-cost analysis of different highway program strategies, for assessing future highway needs and for assessing the transportation and selected aspects of environmental performance of the highway system. It operates on the HPMS database consisting of approximately 100,000 highway sections throughout the United States. Based on such factors as type of pavement surface, current measure of pavement roughness, number of lanes, volume-to-capacity ratio, traffic volumes, it uses benefit-cost analysis and minimum tolerable conditions to assess the mix of highway work (e.g. reconstruction, rehabilitation, resurfacing, widening) required on the network. One can impose budget constraints for various years into the future and analyze alternative scenarios. HERS calculates the benefits (avoidable travel time, vehicle operating, accident) and takes into account capital and maintenance costs. HERS also projects various performance measures including number of fatal and personal injury accidents, average speed, volume-to-capacity ratio, energy consumption, and air pollution emissions (CO, NOx, HC). States can apply HERS to their own HPMS data base and can use HERS for long range planning and exploring highway program options.
Highway	HPMS	HPMS is a simulation model for assessing future needs on the national highway system.
Performance Monitoring System	iFACTS	It runs on a database consisting of over 100,000 sample highway sections from throughout the United States. It can also operate on a database for a single state. The simulation uses data on pavement type, pavement condition (International Roughness Index), number of lanes, lane width, shoulder width, traffic volume, percent trucks in order to determine whether capacity improvements or pavement actions such as reconstruction, rehabilitation and resurfacing are required. Minimum tolerable conditions for pavement condition and congestion (volume-to-capacity) determine actions that will be required in the future. HPMS estimates emissions, energy consumption, and accidents. Results obtained from using the model are included in annual reports to Congress on the condition and performance of the national surface transportation system. Numerous states have used HPMS as part of highway system planning studies.
internet Financial Accounting Cost	IFACTS	Several years ago, the FAA ANS-500 division replaced the manual processes and applications used to record their facility and equipment Cuff records. Cuff records are
Tracking System)		defined as detailed, informal, unofficial, "off the cuff" accounting records. Starting In February 2000, Booz-Allen and Hamilton provided software development technical support for the development of the Intranet Financial Accounting and Cuff Tracking System (iFACTS). The data used by iFACTS is downloaded from several independent applications and will help integrate the ANS-500 financial management systems. iFACTS is a program management tracking system that allows ANS-500 administrators to execute and manage budgets. iFACTS provides a method to reconcile Cuff records with the official accounting system used to track appropriated funds, the Departmental Accounting Financial Information System (DAFIS). As a web-based application, iFACTS now makes available real-time regional and national budget execution information that was formerly available only through a tedious manual collection process. The system provides a means to facilitate communication between the regions and headquarters senior management on budget issues.

Appendix E: Laws and Regulations

Historically, transportation organizations prioritized their environmental data collection needs based upon legislative and regulatory mandates. Although that orientation has shifted over the past decade to an emphasis on collecting the environmental and other data that would most support proactive, environmental stewardship decisions and actions, legislative and regulatory data drivers remain an important component of State DOT and MPO environmental data collection efforts.

Current Legislative and Regulatory Data Drivers

The matrices in this section (Tables 4-10 through 4-16) outline environmental laws that are potentially applicable to each lifecycle phase of a transportation project. The matrices provide a summary of legal requirements that need to be supported by data. There is a great deal of overlap in data requirements among the transportation decision making lifecycle phases, which allows State DOTs and MPOs to identify opportunities for consolidation and streamlining.

The matrices provide information on federal laws and do not cover state laws. State laws show wide variation and users should consult the local state department of transportation for advice on applicable laws and data requirements. Many states have published handbooks that explain the environmental requirements of transportation projects and include information on applicable federal and state laws. Many environmental laws provide states, territories, and Native American tribes with the opportunity to become authorized to implement regulations at a state level. These programs must be at least as stringent as federal requirements, and states, territories, and tribes are allowed to add additional requirements. An EIM&DSS for State DOTs and MPOs will need the ability for organizations to maintain their own banks of state and local legislative and regulatory requirements in addition to a core set of federal requirements.

Each matrix shows existing environmental laws that are applicable to that life-cycle phase. These environmental laws dictate the data requirements for each life-cycle phase. However, the data requirements are not delineated in these matrices. The matrices provide only existing laws, and do not include proposed laws or regulations because 1) at the federal level there are not many new emerging environmental laws, and 2) survey results indicated that proposed laws and regulations are a low priority for most responding State DOTs and MPOs (see Appendix B for the detailed preliminary survey results).

These matrices are based on a checklist approach and may not necessarily cover all relevant laws or regulations. The intention is to be broadly inclusive, but not to provide a complete checklist of all applicable laws. In addition, laws are continually being updated and amended with further data requirements being added to the transport project arena.

Planning Legislative and Regulatory Data Drivers

Table ?: Planning Legislative and Regulatory Data Drivers

	Long Range Plans	Strategic Plans	Modal Plans	Policy Plans	Business Plans	System Plans
American Indian Religious Freedom Act	7 #	7 #	7 #	7 #	7 #	7 #
Antiquities Act of 1906	7 #	7 #	7 #	7 #	7 #	7 #
Archaeological and Historic Preservation Act of 1974	7 #	7 #	7 #	7 #	7 #	7 #
Archaeological Resources Protection Act of 1979	7 #	7 #	7 #	7 #	7 #	7 #
Bald and Golden Eagle Protection Act	7 #	7 #	7 #	7 #	7 #	7 #
Clean Air Act	7 #	7 #	7 #	7 #	7 #	7 #
Clean Water Act	7 #	7 #	7 #	7 #	7 #	7 #
Coastal Zone Management Act	7 #	7 #	7 #	7 #	7 #	7 #
Comprehensive Environmental Response, Compensation, and Liability Act (CERCLA)	7 #	7 #	7 #	7 #	7 #	7 #
Emergency Wetlands Resources Act of 1986	7 #	7 #	7 #	7 #	7 #	7 #
Endangered Species Act	7 #	7 #	7 #	7 #	7 #	7 #
EO 11593 Protection and Enhancement of the Cultural Environment	7 #	7 #	7 #	7 #	7 #	7 #
EO 11990 Protection of Wetlands	7 #	7 #	7 #	7 #	7 #	7 #
EO 11988 Floodplain Management	7 #	7 #	7 #	7 #	7 #	7 #
EO 12898 Federal Actions to Address Environmental Justice in Minority Populations and Low-Income Populations	7 #	7 #	7 #	7 #	7 #	7 #
EO 13089 Coral Reef Protection	7 #	7 #	7 #	7 #	7 #	7 #
Farmland Protection Policy Act	7 #	7 #	7 #	7 #	7 #	7 #
Federal Aid Highway Act (Section 4(f)	7 #	7 #	7 #	7 #	7 #	7 #
Federal Insecticide, Fungicide and Rodenticide Act	7 #	7 #	7 #	7 #	7 #	7 #
Federal Water Pollution Control Act	7 #	7 #	7 #	7 #	7 #	7 #
Fish and Wildlife Coordination Act	7 #	7 #	7 #	7 #	7 #	7 #
Hazardous Materials Transportation Act	7 #	7 #	7 #	7 #	7 #	7 #
Land and Water Conservation Fund Act	7 #	7 #	7 #	7 #	7 #	7 #
Marine Mammal Protection Act	7 #	7 #	7 #	7 #	7 #	7 #
National Environmental Policy Act (NEPA)	7 #	7 #	7 #	7 #	7 #	7 #
National Historic Preservation Act	7 #	7 #	7 #	7 #	7 #	7 #
National Trails System Act	7 #	7 #	7 #	7 #	7 #	7 #
National Wild and Scenic Rivers Act	7 #	7 #	7 #	7 #	7 #	7 #
Noise Control Act of 1972	7 #	7 #	7 #	7 #	7 #	7 #
Resource Conservation and Recovery Act (RCRA)	7 #	7 #	7 #	7 #	7 #	7 #
Rivers and Harbors Act	7 #	7 #	7 #	7 #	7 #	7 #
Safe Drinking Water Act	7 #	7 #	7 #	7 #	7 #	7 #
Solid Waste Disposal Act	7 #	7 #	7 #	7 #	7 #	7 #
Surface Transportation and Uniform Relocation Assistance Act of 1987	7 #	7 #	7 #	7 #	7 #	7 #
Superfund Amendments and Reauthorization Act (SARA)	7 #	7 #	7 #	7 #	7 #	7 #
Toxic Substance Control Act	7 #	7 #	7 #	7 #	7 #	7 #
Wilderness Act	7 #	7 #	7 #	7 #	7 #	7 #

Programming Legislative and Regulatory Data Drivers

Table 2: Programming Legislative and Regulatory Data Drivers

American Indian Religious Freedom Act Antiquities Act of 1906 Archaeological and Historic Preservation Act of 1974 Archaeological Resources Protection Act of 1979 Bald and Golden Eagle Protection Act Clean Air Act Clean Air Act Clean Water Act Coastal Zone Management Act Comprehensive Environmental Response, Compensation, and Liability Act (CERCLA) Emergency Wetlands Resources Act of 1986 Endangered Species Act EO 11593 Protection and Enhancement of the Cultural Environment EO 11990 Protection of Wetlands EO 11988 Floodplain Management EO 12898 Federal Actions to Address Environmental Justice in Minority Populations & Low-Income Populations EO 13089 Coral Reef Protection Farmland Protection Policy Act Federal Nath Highway Act (Section 4(f) Federal Insecticide, Fungicide and Rodenticide Act Fish and Wildlife Coordination Act Hazardous Materials Transportation Act ** ** ** ** ** ** ** ** **	7 # 7 # 7 # 7 # 7 #	* *
Archaeological and Historic Preservation Act of 1974 Archaeological Resources Protection Act of 1979 Bald and Golden Eagle Protection Act Clean Air Act Clean Water Act Clean Water Act Coastal Zone Management Act Comprehensive Environmental Response, Compensation, and Liability Act (CERCLA) Emergency Wetlands Resources Act of 1986 Endangered Species Act EO 11593 Protection and Enhancement of the Cultural Environment EO 11990 Protection of Wetlands EO 12988 Floodplain Management EO 12989 Federal Actions to Address Environmental Justice in Minority Populations & Low-Income Populations EO 13089 Coral Reef Protection Farmland Protection Policy Act Federal Mid Highway Act (Section 4(f) Federal Water Pollution Control Act Fish and Wildlife Coordination Act * * * * * * * * * * * * *	7 # 7 # 7 #	
Archaeological Resources Protection Act of 1979 Archaeological Resources Protection Act of 1979 * Bald and Golden Eagle Protection Act of 1979 * Clean Air Act Clean Water Act Coastal Zone Management Act * Comprehensive Environmental Response, Compensation, and Liability Act (CERCLA) Emergency Wetlands Resources Act of 1986 Endangered Species Act EO 11593 Protection and Enhancement of the Cultural Environment * EO 11990 Protection of Wetlands EO 11988 Floodplain Management EO 12898 Federal Actions to Address Environmental Justice in Minority Populations & Low-Income Populations EO 13089 Coral Reef Protection * Federal Aid Highway Act (Section 4(f) Federal Water Pollution Control Act Fish and Wildlife Coordination Act * Hazardous Materials Transportation Act	7 #	*
Bald and Golden Eagle Protection Act Clean Air Act Clean Water Act Coastal Zone Management Act Comprehensive Environmental Response, Compensation, and Liability Act (CERCLA) Emergency Wetlands Resources Act of 1986 Endangered Species Act EO 11593 Protection and Enhancement of the Cultural Environment EO 11990 Protection of Wetlands EO 11988 Floodplain Management EO 12898 Federal Actions to Address Environmental Justice in Minority Populations & Low-Income Populations EO 13089 Coral Reef Protection Farmland Protection Policy Act Federal Aid Highway Act (Section 4(f) Federal Insecticide, Fungicide and Rodenticide Act Federal Water Pollution Control Act Fish and Wildlife Coordination Act * * * * * * * * * * * * *	7 #	
Bald and Golden Eagle Protection Act Clean Air Act Clean Water Act Coastal Zone Management Act Comprehensive Environmental Response, Compensation, and Liability Act (CERCLA) Emergency Wetlands Resources Act of 1986 Endangered Species Act EO 11593 Protection and Enhancement of the Cultural Environment EO 11990 Protection of Wetlands EO 11988 Floodplain Management EO 12898 Federal Actions to Address Environmental Justice in Minority Populations & Low-Income Populations EO 13089 Coral Reef Protection Farmland Protection Policy Act Federal Aid Highway Act (Section 4(f) Federal Insecticide, Fungicide and Rodenticide Act Federal Water Pollution Control Act Fish and Wildlife Coordination Act * * * * * * * * * * * * *		*
Clean Water Act Coastal Zone Management Act Comprehensive Environmental Response, Compensation, and Liability Act (CERCLA) Emergency Wetlands Resources Act of 1986 Endangered Species Act EO 11593 Protection and Enhancement of the Cultural Environment EO 11990 Protection of Wetlands EO 11988 Floodplain Management EO 12898 Federal Actions to Address Environmental Justice in Minority Populations & Low-Income Populations EO 13089 Coral Reef Protection Farmland Protection Policy Act Federal Aid Highway Act (Section 4(f) Federal Insecticide, Fungicide and Rodenticide Act Federal Water Pollution Control Act Fish and Wildlife Coordination Act * * * * * * * * * * * * *		*
Coastal Zone Management Act Comprehensive Environmental Response, Compensation, and Liability Act (CERCLA) Emergency Wetlands Resources Act of 1986 Endangered Species Act EO 11593 Protection and Enhancement of the Cultural Environment EO 11990 Protection of Wetlands EO 11988 Floodplain Management EO 12898 Federal Actions to Address Environmental Justice in Minority Populations & Low-Income Populations EO 13089 Coral Reef Protection Farmland Protection Policy Act Federal Aid Highway Act (Section 4(f) Federal Insecticide, Fungicide and Rodenticide Act Federal Water Pollution Control Act Fish and Wildlife Coordination Act Hazardous Materials Transportation Act * * * * * * * * * * * * *	7 #	*
Comprehensive Environmental Response, Compensation, and Liability Act (CERCLA) Emergency Wetlands Resources Act of 1986 Endangered Species Act EO 11593 Protection and Enhancement of the Cultural Environment EO 11990 Protection of Wetlands EO 11988 Floodplain Management EO 12898 Federal Actions to Address Environmental Justice in Minority Populations & Low-Income Populations EO 13089 Coral Reef Protection * Federal Aid Highway Act (Section 4(f) Federal Insecticide, Fungicide and Rodenticide Act Federal Water Pollution Control Act Fish and Wildlife Coordination Act Hazardous Materials Transportation Act * * * * * * * * * * * * *	7 #	*
Emergency Wetlands Resources Act of 1986 Endangered Species Act EO 11593 Protection and Enhancement of the Cultural Environment EO 11990 Protection of Wetlands EO 11988 Floodplain Management EO 12898 Federal Actions to Address Environmental Justice in Minority Populations & Low-Income Populations EO 13089 Coral Reef Protection Farmland Protection Policy Act Federal Aid Highway Act (Section 4(f) Federal Insecticide, Fungicide and Rodenticide Act Federal Water Pollution Control Act Fish and Wildlife Coordination Act Hazardous Materials Transportation Act * * * * * * * * * * * * *	7 #	*
Endangered Species Act EO 11593 Protection and Enhancement of the Cultural Environment EO 11990 Protection of Wetlands EO 11988 Floodplain Management EO 12898 Federal Actions to Address Environmental Justice in Minority Populations & Low-Income Populations EO 13089 Coral Reef Protection Farmland Protection Policy Act Federal Aid Highway Act (Section 4(f) Federal Insecticide, Fungicide and Rodenticide Act Federal Water Pollution Control Act Fish and Wildlife Coordination Act Hazardous Materials Transportation Act * * * * * * * * * * * * *	7 #	*
EO 11593 Protection and Enhancement of the Cultural Environment EO 11990 Protection of Wetlands EO 11988 Floodplain Management EO 12898 Federal Actions to Address Environmental Justice in Minority Populations & Low-Income Populations EO 13089 Coral Reef Protection Farmland Protection Policy Act Federal Aid Highway Act (Section 4(f) Federal Insecticide, Fungicide and Rodenticide Act Federal Water Pollution Control Act Fish and Wildlife Coordination Act Hazardous Materials Transportation Act * * * * * * * * * * * * *	7 #	*
EO 11990 Protection of Wetlands EO 11988 Floodplain Management EO 12898 Federal Actions to Address Environmental Justice in Minority Populations & Low-Income Populations EO 13089 Coral Reef Protection Farmland Protection Policy Act Federal Aid Highway Act (Section 4(f) Federal Insecticide, Fungicide and Rodenticide Act Federal Water Pollution Control Act Fish and Wildlife Coordination Act Hazardous Materials Transportation Act * * * * * * * * * * * * *	7 #	*
EO 11988 Floodplain Management EO 12898 Federal Actions to Address Environmental Justice in Minority Populations & Low-Income Populations * EO 13089 Coral Reef Protection * Farmland Protection Policy Act Federal Aid Highway Act (Section 4(f) Federal Insecticide, Fungicide and Rodenticide Act Federal Water Pollution Control Act Fish and Wildlife Coordination Act Hazardous Materials Transportation Act * * * * * * * * * * * * *	7 #	*
EO 12898 Federal Actions to Address Environmental Justice in Minority Populations & Low-Income Populations EO 13089 Coral Reef Protection Farmland Protection Policy Act Federal Aid Highway Act (Section 4(f) Federal Insecticide, Fungicide and Rodenticide Act Federal Water Pollution Control Act Fish and Wildlife Coordination Act Hazardous Materials Transportation Act *	7 #	*
EO 13089 Coral Reef Protection	7 #	*
Farmland Protection Policy Act Federal Aid Highway Act (Section 4(f) Federal Insecticide, Fungicide and Rodenticide Act Federal Water Pollution Control Act Fish and Wildlife Coordination Act Hazardous Materials Transportation Act *	7 #	*
Federal Aid Highway Act (Section 4(f) Federal Insecticide, Fungicide and Rodenticide Act Federal Water Pollution Control Act Fish and Wildlife Coordination Act Hazardous Materials Transportation Act *	7 #	*
Federal Aid Highway Act (Section 4(f) Federal Insecticide, Fungicide and Rodenticide Act Federal Water Pollution Control Act Fish and Wildlife Coordination Act Hazardous Materials Transportation Act *	7 #	*
Federal Insecticide, Fungicide and Rodenticide Act Federal Water Pollution Control Act Fish and Wildlife Coordination Act Hazardous Materials Transportation Act *	7 #	*
Fish and Wildlife Coordination Act Hazardous Materials Transportation Act *	7 #	*
Hazardous Materials Transportation Act *	7 #	*
Hazardous Materials Transportation Act	7 #	*
1 1 100 1 0 1 5 1 1 1	7 #	*
Land and Water Conservation Fund Act *	7 #	*
Marine Mammal Protection Act *	7 #	*
National Environmental Policy Act (NEPA) *	7 #	*
National Historic Preservation Act *	7 #	*
National Trails System Act *	7 #	*
National Wild and Scenic Rivers Act *	7 #	*
Noise Control Act of 1972 *	7 #	*
Resource Conservation and Recovery Act (RCRA) *	7 #	*
Rivers and Harbors Act *	7 #	*
Safe Drinking Water Act *	7 #	*
Solid Waste Disposal Act *	7 #	*
Surface Transportation and Uniform Relocation Assistance Act of 1987 *	7 #	*
Superfund Amendments and Reauthorization Act (SARA) *	7 #	*
Toxic Substance Control Act *	7 #	*
Wilderness Act *	7 #	*

^{*}Currently there is no formal requirement for State DOTs and MPOs to create Programmatic Environmental Impact Statements (EISs), however, over time the adoption of a Multi-Year Investment program or a budget could be deemed a major action having a significant impact on the environment and require an EIS. This could trigger comprehensive data collection needs that are responsive to a broad range of legal and regulatory requirements.

Project Development Legislative and Regulatory Data Drivers

Table 0-3: Project Development Legislative and Regulatory Data Drivers

	Project Planning	Project Design	Construction
American Indian Religious Freedom Act	7 #	7 #	
Antiquities Act of 1906	7 #	7 #	
Archaeological and Historic Preservation Act of 1974	7 #	7 #	
Archaeological Resources Protection Act of 1979	7 #	7 #	
Bald and Golden Eagle Protection Act	7 #	7 #	
Clean Air Act	7 #	7 #	7 #
Clean Water Act	7 #	7 #	7 #
Coastal Zone Management Act	7 #	7 #	
Comprehensive Environmental Response, Compensation, and Liability Act (CERCLA)	7 #	7 #	7 #
Emergency Wetlands Resources Act of 1986	7 #	7 #	7 #
Endangered Species Act	7 #	7 #	7 #
EO 11593 Protection and Enhancement of the Cultural Environment	7 #	7 #	
EO 11990 Protection of Wetlands	7 #	7 #	7 #
EO 11988 Floodplain Management	7 #	7 #	7 #
EO 12898 Federal Actions to Address Environmental Justice in Minority Populations and Low- Income Populations	7 #	7 #	7 #
EO 13089 Coral Reef Protection	7 #	7 #	
Farmland Protection Policy Act	7 #	7 #	
Federal Aid Highway Act (Section 4(f)	7 #	7 #	
Federal Insecticide, Fungicide and Rodenticide Act	7 #	7 #	7 #
Federal Water Pollution Control Act	7 #	7 #	7 #
Fish and Wildlife Coordination Act	7 #	7 #	
Hazardous Materials Transportation Act	7 #	7 #	7 #
Land and Water Conservation Fund Act	7 #	7 #	
Marine Mammal Protection Act	7 #	7 #	
National Environmental Policy Act (NEPA)	7 #	7 #	
National Historic Preservation Act	7 #	7 #	
National Trails System Act	7 #	7 #	7 #
National Wild and Scenic Rivers Act	7 #	7 #	7 #
Noise Control Act of 1972	7 #	7 #	7 #
Resource Conservation and Recovery Act (RCRA)	7 #	7 #	7 #
Rivers and Harbors Act	7 #	7 #	7 #
Safe Drinking Water Act	7 #	7 #	7 #
Solid Waste Disposal Act	7 #	7 #	7 #
Surface Transportation and Uniform Relocation Assistance Act of 1987	7 #	7 #	
Superfund Amendments and Reauthorization Act (SARA)	7 #	7 #	7 #
Toxic Substance Control Act	7 #	7 #	7 #
Wilderness Act	7 #	7 #	

Operations Legislative and Regulatory Data Drivers

Table 0-4: Operations Legislative and Regulatory Data Drivers

	Transit Operations	Aircraft Operations	Watercraft Operations	Freight Operations	Emergency Management	Incident Management	Signal Management	Traffic Control (ITS)
American Indian Religious Freedom Act								
Antiquities Act of 1906								
Archaeological and Historic Preservation Act of 1974								
Archaeological Resources Protection Act of 1979								
Bald and Golden Eagle Protection Act								
Clean Air Act	7 #	7 #	7 #	7 #	7 #	7 #	7 #	7 #
Clean Water Act	7 #	7 #	7 #	7 #	7 #	7 #	7 #	7 #
Coastal Zone Management Act			7 #		7 #	7 #		
Comprehensive Environmental Response, Compensation, and Liability Act (CERCLA)	7 #	7 #	7 #	7 #	7 #	7 #		
Emergency Wetlands Resources Act of 1986			7 #		7 #	7 #		
Endangered Species Act	7 #	7 #	7 #		7 #	7 #		
EO 11593 Protection and Enhancement of the Cultural Environment	7 #	7 #	7 #	7 #	7 #	7 #		7 #
EO 11990 Protection of Wetlands			7 #		7 #	7 #		
EO 11988 Floodplain Management			7 #		7 #	7 #		
EO 12898 Federal Actions to Address Environmental Justice in Minority Populations and Low-Income Populations	7 #	7 #	7 #	7 #				
EO 13089 Coral Reef Protection			7 #		7 #	7 #		
Farmland Protection Policy Act								
Federal Aid Highway Act (Section 4(f)								
Federal Insecticide, Fungicide and Rodenticide Act	7 #	7 #	7 #	7 #				
Federal Water Pollution Control Act	7 #	7 #	7 #	7 #	7 #	7 #		
Fish and Wildlife Coordination Act	7 #	7 #	7 #					
Hazardous Materials Transportation Act	7 #	7 #	7 #	7 #	7 #	7 #		
Land and Water Conservation Fund Act			7 #					
Marine Mammal Protection Act			7 #					
National Environmental Policy Act (NEPA)	7 #	7 #	7 #	7 #	7 #	7 #	7 #	7 #
National Historic Preservation Act	7 #	7 #	7 #	7 #	7 #	7 #	7 #	7 #
National Trails System Act								
National Wild and Scenic Rivers Act			7 #	#				
Noise Control Act of 1972	7 #	7 #	7 #	7 #				
Resource Conservation and Recovery Act (RCRA)	7 #	7 #	7 #	7 #	7 #	7 #		
Rivers and Harbors Act	#	#	7 #	#	#	#		
Safe Drinking Water Act	7 #	7 #	7 #	7 #	7 #	7 #		
Solid Waste Disposal Act	7 #	7 #	7 #	7 #	7 #	7 #		
Surface Transportation & Uniform Relocation Assistance Act of 1987	#	#						
Superfund Amendments and Reauthorization Act (SARA)	7 #	7 #	7 #	7 #	7 #	7 #		
Toxic Substance Control Act	7 #	7 #	7 #	7 #	7 #	7 #		
Wilderness Act	_	_			-			

Maintenance Legislative and Regulatory Data Drivers

Table 0-5: Maintenance Legislative and Regulatory Data Drivers (Part 1)

Table 0-5. Maintenance Le	Patching	Shoulder		Drainage	Mowing & Veg. Control	Erosion Control	Painting	Bridge	Signal
American Indian Religious Freedom Act		#	#	#	#	#			
Antiquities Act of 1906	#	#	#	#	#	#			
Archaeological and Historic Preservation Act of 1974	#	#	#	#	#	#			
Archaeological Resources Protection Act of 1979	#	7 #	#	7 #	#	#		7 #	
Bald and Golden Eagle Protection Act	#	#	#	#	#	#		-	
Clean Air Act	#	7 #	#	#	7 #	#	7 #	7 #	
Clean Water Act	7 #	7 #	7 #	7 #	7 #	7 #	7 #	7 #	
Coastal Zone Management Act	#	7 #	7 #	7 #	7 #	7 #	7 #	7 #	
Comprehensive Environmental Response, Compensation & Liability Act (CERCLA)	7 #	#	7 #	#	7 #	#	7 #	7 #	
Emergency Wetlands Resources Act of 1986	#	#	7 #	7 #	7 #	7 #	7 #	7 #	
Endangered Species Act	#	#	7 #	7 #	7 #	7 #		7 #	
EO 11593 Protection and Enhancement of the Cultural Environment	#	#	#	#	#	#	-	-	
EO 11990 Protection of Wetlands	#	7 #	7 #	7 #	7 #	7 #		7 #	
EO 11988 Floodplain Management	#	7 #	7 #	7 #	7 #	7 #		7 #	
EO 12898 Federal Actions to Address Environmental Justice in Minority Populations and Low-Income Populations	##	#	#	#	#	#	1	1	
EO 13089 Coral Reef Protection	#	#	#	#	#	7 #	-	-	
Farmland Protection Policy Act	#	7 #	7 #	7 #	7 #	7 #	-	-	
Federal Aid Highway Act (Section 4(f)	#	#	#	#	#	#	-	-	
Federal Insecticide, Fungicide and Rodenticide Act	#	#	#	#	7 #	7 #	-	-	
Federal Water Pollution Control Act	7 #	7 #	7 #	7 #	7 #	7 #	7 #	7 #	
Fish and Wildlife Coordination Act	#	7 #	7 #	7 #	7 #	7 #		7 #	
Hazardous Materials Transportation Act	7 #	#	7 #	#	7 #	#	7 #	7 #	
Land and Water Conservation Fund Act	#	7 #	7 #	7 #	7 #	7 #		7 #	
Marine Mammal Protection Act	#	#	#	#	#	#		-	
National Environmental Policy Act (NEPA)	7 #	7 #	7 #	7 #	7 #	7 #	7 #	7 #	
National Historic Preservation Act	#	#	#	#	#	#		7 #	
National Trails System Act	#	#	#	#	#	#		-	
National Wild and Scenic Rivers Act	#	#	#	7 #	7 #	7 #	7 #	7 #	
Noise Control Act of 1972	7 #	7 #	#	#	#	#	-	7 #	
Resource Conservation and Recovery Act (RCRA)	#	7 #	7 #	7 #	7 #	#	7 #	7 #	
Rivers and Harbors Act	#	#	#	7 #	#	#		7 #	
Safe Drinking Water Act	#	7 #	7 #	7 #	7 #	7 #	7 #	7 #	
Solid Waste Disposal Act	7 #	7 #	7 #	7 #	7 #	#	7 #	7 #	
Surface Transportation and Uniform Relocation Assistance Act of 1987	#	#		-			-	-	
Superfund Amendments and Reauthorization Act (SARA)	#		7 #	7 #	7 #		7 #	7 #	
Toxic Substance Control Act	7 #				7 #	7 #	7 #	7 #	
Wilderness Act									

Table 0-6: Maintenance Legislative and Regulatory Data Drivers (Part 2)

Maintenance (cont.)		Emergency Maint.	Rest Areas	Tunnel Maint.	Material Handling & Storage	Equipment Servicing	Resurfacing
American Indian Religious Freedom Act			:				
Antiquities Act of 1906			:		:		
Archaeological and Historic Preservation Act of 1974			:		:		
Archaeological Resources Protection Act of 1979			:	7 #	7 #		
Bald and Golden Eagle Protection Act		:	:		:		
Clean Air Act	7 #		7 #	7 #	7 #	7 #	7 #
Clean Water Act	7 #		7 #	7 #	7 #	7 #	7 #
Coastal Zone Management Act	7 #		7 #		7 #	=	
Comprehensive Environmental Response, Compensation, and Liability Act	7 #		:		7 #		
Emergency Wetlands Resources Act of 1986	7 #				7 #	=	
Endangered Species Act	7 #		:		7 #		
EO 11593 Protection and Enhancement of the Cultural Environment	#		:		:		
EO 11990 Protection of Wetlands	7 #		7 #	:	7 #		
EO 11988 Floodplain Management	7 #				7 #		
EO 12898 Federal Actions to Address Environmental Justice in Minority Populations	,,	"	,,	"	,,		
and Low-Income Populations	#	#	#	#	#	,	
EO 13089 Coral Reef Protection					:		
Farmland Protection Policy Act					7 #		
Federal Aid Highway Act (Section 4(f)					:		
Federal Insecticide, Fungicide and Rodenticide Act	7 #		7 #		7 #	7 #	
Federal Water Pollution Control Act	7 #	7 #			7 #	7 #	
Fish and Wildlife Coordination Act	7 #		7 #		7 #		
Hazardous Materials Transportation Act	7 #				7 #	7 #	
Land and Water Conservation Fund Act			7 #		7 #	=	
Marine Mammal Protection Act					:		
National Environmental Policy Act (NEPA)	7 #		:		7 #	-	7 #
National Historic Preservation Act					7 #	:	
National Trails System Act					:		
National Wild and Scenic Rivers Act				7 #	7 #	7 #	7 #
Noise Control Act of 1972					7 #	:	
Resource Conservation and Recovery Act (RCRA)			7 #	:	7 #	7 #	7 #
Rivers and Harbors Act			:		7 #		
Safe Drinking Water Act			7 #		7 #	:	
Solid Waste Disposal Act	7 #		:		7 #		
Surface Transportation and Uniform Relocation Assistance Act of 1987	#	#			:		
Superfund Amendments and Reauthorization Act (SARA)			:		7 #	7 #	
Toxic Substance Control Act	7 #		:	7 #	7 #	7 #	7 #
Wilderness Act		:	:		7 #		

Closure and Decommissioning Legislative and Regulatory Data Drivers

Table 0-7: Closure and Decommissioning Legislative and Regulatory Data Drivers

	Facilities	Airports	Ports	Roads	Bridges	Railways	Deconstruction
American Indian Religious Freedom Act	:	#		#	#	#	:
Antiquities Act of 1906	#	#	#	#	#	#	:
Archaeological and Historic Preservation Act of 1974	7 #	7 #	7 #	7 #	7 #	7 #	7 #
Archaeological Resources Protection Act of 1979	7 #	7 #	7 #	7 #	7 #	7 #	7 #
Bald and Golden Eagle Protection Act	#	#	#	#	#	#	
Clean Air Act	7 #	7 #	7 #	7 #	7 #	7 #	7 #
Clean Water Act	7 #	7 #	7 #	7 #	7 #	7 #	7 #
Coastal Zone Management Act	#	#	7 #	#	7 #	7 #	7 #
Comprehensive Environmental Response, Compensation, and Liability Act (CERCLA)	7 #	7 #	7 #	7 #	7 #	7 #	7 #
Emergency Wetlands Resources Act of 1986	7 #	7 #	7 #	7 #	7 #	7 #	7 #
Endangered Species Act	7 #	7 #	7 #	7 #	7 #	7 #	7 #
EO 11593 Protection and Enhancement of the Cultural Environment	7 #	#	#	7 #	7 #	7 #	7 #
EO 11990 Protection of Wetlands	7 #	7 #	7 #	7 #	7 #	7 #	7 #
EO 11988 Floodplain Management	7 #	7 #	7 #	7 #	7 #	7 #	7 #
EO 12898 Federal Actions to Address Environmental Justice in Minority Populations and	7 #	7 #	7 #	7 #	7 #	7 #	7 #
Low-Income Populations	/ #	/ #	/ #	/ #	/ #	/ #	/ #
EO 13089 Coral Reef Protection	#	#	7 #	#	#	#	
Farmland Protection Policy Act	#	#	#	#	#	#	1
Federal Aid Highway Act (Section 4(f)	#	#	#	#	#	#	1
Federal Insecticide, Fungicide and Rodenticide Act	#	#	#	#	#	#	:
Federal Water Pollution Control Act	7 #	7 #	7 #	7 #	7 #	7 #	7 #
Fish and Wildlife Coordination Act	7 #	7 #	7 #	7 #	7 #	7 #	7 #
Hazardous Materials Transportation Act	7 #	7 #	7 #	7 #	7 #	7 #	7 #
Land and Water Conservation Fund Act	7 #	7 #	7 #	7 #	7 #	7 #	7 #
Marine Mammal Protection Act	#	#	7 #	#	#	#	:
National Environmental Policy Act (NEPA)	7 #	7 #	7 #	7 #	7 #	7 #	7 #
National Historic Preservation Act	7 #	7 #	7 #	7 #	7 #	7 #	7 #
National Trails System Act	#	#	#	7 #	#	7 #	:
National Wild and Scenic Rivers Act	#	#	#	#	7 #	#	7 #
Noise Control Act of 1972	7 #	7 #	7 #	7 #	7 #	7 #	7 #
Resource Conservation and Recovery Act (RCRA)	7 #	7 #	7 #	7 #	7 #	7 #	7 #
Rivers and Harbors Act	7 #	#	7 #	#	#	#	7 #
Safe Drinking Water Act	7 #	7 #	7 #	7 #	7 #	7 #	7 #
Solid Waste Disposal Act	7 #	7 #	7 #	7 #	7 #	7 #	7 #
Surface Transportation and Uniform Relocation Assistance Act of 1987	#		7 #	7 #	7 #	7 #	
Superfund Amendments and Reauthorization Act (SARA)	7 #	7 #	7 #	7 #	7 #	7 #	7 #
Toxic Substance Control Act	7 #	7 #	7 #	7 #	7 #	7 #	7 #
Wilderness Act							

Future Legislative and Regulatory Data Trends

The growth in global environmental awareness and the increasing human impact on the environment is likely to have influence on future environmental laws and regulations. Several trends that could potentially impact US transportation projects can be identified.

Global Climate Change. These trends include the effects of international treaties to combat global climate change. Laws could be altered to encourage increases in less polluting transport modes, to restrict highway construction, or to mandate a shift to alternative fuel vehicles. The distribution of emissions allowances could also impact state laws and the requirements placed on transportation projects. As a result, managing the already important air quality and emissions data could become a large factor in any EIM&DSS. To accommodate such requirements, the system will have to be capable of including multiple air quality modeling and decision support tools. One potential solution under discussion is for some form of emissions trading scheme. This could have profound implications for transportation project programming and planning.

Market Mechanisms and Laissez Faire. The new Bush administration is likely to encourage increased reliance on market forces on transportation and to place greater emphasis on voluntary pollution control mechanisms, rather than regulatory directives. This could have regulatory implications in terms of a shift to more relaxed environmental laws concerning air and water quality, and a reduction in the environmental data requirements placed on transportation planners. Market incentive programs could be used to encourage the reduction of polluting activities and the development of new less polluting alternatives.

Shadow Prices for Environmental Impacts. Another trend that could impact environmental laws and regulations is an increased use of shadow prices to evaluate environmental impacts. A shadow price is an imputation of economic value when a market price is absent. Shadow pricing may become more prevalent as an aid to decision making to meet possible commitments to combat global climate change or more local (or state) issues. The trend towards socially and environmentally responsible investing may also create a driver for companies and organizations in the transport sector to value their environmental impacts in economic terms, allowing comparison with actions and resources already evaluated in the marketplace. In terms of legislation, such a trend could encourage lawmakers to demand shadow pricing of environmental impacts as a means of improving their decision-making processes.

Globalization and the Harmonization of Regulations. The rise in globalization across many economic sectors could also have impacts for transportation. The air transport sector already has a global body: the International Civil Aviation Organization (ICAO) that seeks to bring harmonization to international air transport issues and laws across its member countries. This harmonization approach could spread to other parts of the transportation sector and have impacts on applicable environmental laws and regulations. This trend has been witnessed within the European Union and it is possible that it could also be applied within the North American Free Trade Agreement (NAFTA) countries or as part of global environmental agreements.

Anti-Sprawl Agenda and Sustainable Development. The growth in the debate about urban sprawl could potentially bring regulatory changes to alter the balance in favor of more sustainable development. This could give rise to a greater focus on pedestrian, bicycle, and public transit transportation projects and a decreased emphasis on road building. Environmental analysis and decision support will need to accommodate these changes.

DATA REQUIREMENTS

Table 4-17 below lists the high-level data requirements that must be supported by an EIM&DSS. These requirements are the result of a synthesis of the literature review, team knowledge, survey input, and best practices documents submitted in response to the email query for Task 2. The table lists data content areas, formats, and management requirements.

Table 0-8: Data Requirements

DATA REQUIREMENTS						
Access/Manage cost and schedule data						
Access/Manage documents						
Access/Manage linear data						
Access/Manage coordinate data						
Access/Manage address matching data						
Convert Linear Coordinate Address matching data						
Access/Manage alternatives scenarios						
Access/Manage Impacts data						
Access/Manage permit/compliance data						
Access/Manage public and other agency comments						
Access/Manage water issues data						
Access/Manage air issues data						
Access/Manage cultural/historic data						
Access/Manage wildlife data						
Access/Manage habitat data						
Access/Manage land use data						
Access/Manage noise data						
Access/Manage mitigation data						
Access/Manage waste/disposal data						
Access/Manage socioeconomic data						
Access/Manage traffic data						
Access/Manage engineering data						
Access/Manage best management practices data						
Access/Manage simulation and model results						
Access/Manage plan sheets						
Store/Retrieve Geo-coded data formats						
Store/Retrieve spreadsheet data formats						
Store/Retrieve relational database data formats						
Store/Retrieve word processing data formats						
Store/Retrieve ITS data formats						
Store/Retrieve multimedia data formats						
Store/Retrieve real-time and static data						

BUSINESS PROCESS DATA DRIVERS

The team analyzed the relationship between the business process requirements of an EIM&DSS for transportation and the data requirements of the system. The results indicated an enormous overlap in data needs across the different business processes; conversely, the data formats and content areas must each be available to many business processes. Very few business processes do not require access to multiple data formats and content areas. The identification of this extreme cross-purpose need for data provides an opportunity for an EIM&DSS to aid State DOTs and MPOs in re-purposing and sharing existing data sources.

T.	<u>able 0-</u>	9: Bu	ısin	ess l	roce	ess a	nd D	ata Re	quire	men	t Over	lap								
	Public Performance Reporting	Public Involvement Programs Activities	Planning Activities	Programming Activities	Project Planning Activities	Project Design Activities	Project Construction	Mitigation/ Enhancement Activities	Operation Activities	Maintenance Activities	Closure & Decommissioning Activities	Regulatory/Policy Compliance Activities	Site Audit Activities	Exercise Simulations, Models, & Management Systems	Program/Project Evaluation	Reporting/ Data Mining Activities	Remote data entry	Data sharing	Interface with external systems	Overlap across business practices
Cost and schedule data	7 #	#	7 :	7 #	7 #	7 #	7 #	7 #	7 #	7 #	7 #	7 #	#	#	7 #	7 #	#	7 #	#	7 #
Documents	##	7 #	7 :	7 #	7 #	7 #	7 #	7 #	7 #	7 #	7 #	7 #	7 #	#	7 #	#	#	#	#	7 #
Linear data	7 #	7 #	7 :	7 #	7 #	7 #	7 #	7 #	7 #	7 #	7 #	7 #	7 #	7 #	7 #	7 #	7 #	7 #	7 #	7 #
Coordinate data	7 #	7 #	7 :	7 #	7 #	7 #	7 #	7 #	7 #	7 #	7 #	7 #	7 #	7 #	7 #	7 #	7 #	7 #	7 #	7 #
Address matching data	7 #	7 #	7 :	7 #	7 #	7 #	7 #	7 #	7 #	7 #	7 #	7 #	7 #	7 #	7 #	7 #	7 #	7 #	7 #	7 #
Convert Linear, Coordinate, Address matching data	7 #	7 #	7 :	7 #	7 #	7 #	7 #	7 #	7 #	7 #	7 #	7 #	7 #	7 #	7 #	7 #	7 #	7 #	7 #	7 #
Alternatives scenarios	##	7 #	7 :	7 #	7 #	7 #	#	7 #	7 #	7 #	#	#	#	7 #	#	#	#	7 #	7 #	#
Impacts data	7 #	7 #	7 :	7 #	7 #	7 #	7 #	7 #	#	#	7 #	7 #	7 #	7 #	7 #	7 #	#	#	7 #	7 #
Permit/compliance data	7 #	7 #	#	#	#	7 #	7 #	7 #	7 #	7 #	7 #	7 #	7 #	#	7 #	7 #	7 #	7 #	7 #	7 #
Public and other agency comments	7 #	7 #	7 :	7 #	7 #	7 #	7 #	7 #	7 #	7 #	7 #	7 #	7 #	#	7 #	7 #	7 #	7 #	7 #	7 #
Water issues data	7 #	7 #	7 :	7 #	7 #	7 #	7 #	7 #	7 #	7 #	7 #	7 #	7 #	7 #	7 #	7 #	7 #	7 #	7 #	7 #
Air issues data	7 #	7 #	7 :	7 #	7 #	7 #	7 #	7 #	7 #	7 #	7 #	7 #	7 #	7 #	7 #	7 #	7 #	7 #	7 #	7 #
Cultural/historic data	7 #	7 #	7 :	7 #	7 #	7 #	7 #	7 #	7 #	7 #	7 #	7 #	7 #	7 #	7 #	7 #	7 #	7 #	7 #	7 #
Wildlife data	7 #	7 #	7 :	7 #	7 #	7 #	7 #	7 #	7 #	7 #	7 #	7 #	7 #	7 #	7 #	7 #	7 #	7 #	7 #	7 #
Habitat data	7 #	7 #	7 :	7 #	7 #	7 #	7 #	7 #	7 #	7 #	7 #	7 #	7 #	7 #	7 #	7 #	7 #	7 #	7 #	7 #
Land use data	7 #	7 #	7 :	7 #	7 #	7 #	7 #	7 #	7 #	7 #	7 #	7 #	7 #	7 #	7 #	7 #	7 #	7 #	7 #	7 #
Noise data	7 #	7 #	7 :	7 #	7 #	7 #	7 #	7 #	7 #	7 #	7 #	7 #	7 #	7 #	7 #	7 #	7 #	7 #	7 #	7 #
Mitigation data	7 #	7 #	7 :	7 #	7 #	7 #	7 #	7 #	7 #	7 #	7 #	7 #	7 #	7 #	7 #	7 #	7 #	7 #	7 #	7 #
Waste/disposal data	7 #	7 #	7 :	7 #	7 #	7 #	7 #	7 #	7 #	7 #	7 #	7 #	7 #	7 #	7 #	7 #	7 #	7 #	7 #	7 #
Socioeconomic data	7 #	7 #	7 :	7 #	7 #	7 #	7 #	7 #	7 #	7 #	7 #	7 #	7 #	7 #	7 #	7 #	7 #	7 #	7 #	7 #
Traffic data	7 #	7 #	7 :	7 #	7 #	7 #	7 #	7 #	7 #	7 #	7 #	7 #	7 #	7 #	7 #	7 #	7 #	7 #	7 #	7 #
Engineering data	7 #	7 #	7 :	7 #	7 #	7 #	7 #	7 #	7 #	7 #	7 #	7 #	7 #	7 #	7 #	7 #	7 #	7 #	7 #	7 #
Best management practices data	7 #	#	#	#	7 #	7 #	7 #	7 #	7 #	7 #	7 #	#	7 #	#	7 #	#	#	7 #	#	7 #
Simulation and model results	##	#	7 :	7 #	7 #	7 #	#	7 #	#	#	7 #	#	#	7 #	#	7 #	7 #	7 #	7 #	7 #
Plan sheets	##	#	7 :	7 #	7 #	7 #	7 #	7 #	7 #	7 #	7 #	7 #	#	#	#	#	7 #	7 #	#	7 #
Geo-coded data formats	7 #	7 #	7 :	7 #	7 #	7 #	7 #	7 #	7 #	7 #	7 #	7 #	7 #	7 #	7 #	7 #	7 #	7 #	7 #	7 #
Spreadsheet data formats	7 #	7 #	7 :	7 #	7 #	7 #	7 #	7 #	7 #	7 #	7 #	7 #	7 #	7 #	7 #	7 #	7 #	7 #	7 #	7 #
Relational database data formats	7 #	7 #	7 :	7 #	7 #	7 #	7 #	7 #	7 #	7 #	7 #	7 #	7 #	7 #	7 #	7 #	7 #	7 #	7 #	7 #
Word processing data formats	7 #	7 #	7 :	7 #	7 #	7 #	7 #	7 #	7 #	7 #	7 #	7 #	7 #	7 #	7 #	7 #	7 #	7 #	7 #	7 #
ITS data formats	7 #	7 #	7 :	7 #	7 #	#	#	#	7 #	#	#	#	#	7 #	7 #	7 #	7 #	7 #	7 #	7 #
Multimedia data formats	7 #	7 #	7 :	7 #	7 #	7 #	7 #	7 #	7 #	7 #	7 #	7 #	7 #	7 #	7 #	#	#	#	7 #	7 #
Real-time and static data	7 #	7 #	7 :	7 #	7 #	7 #	7 #	7 #	7 #	7 #	7 #	7 #	7 #	7 #	7 #	7 #	7 #	7 #	7 #	7 #

Appendix F. Definitions of Entities

The entity relationship diagrams in this report were prepared with a computerassisted software engineering tool, ERwin. A relationship is used in an ERwin logical data model to show that there is an association or link between two entities, or between an entity and itself. You can use ERwin's logical modeling features to create these five types of relationships:

- Identifying relationship
- Non-identifying relationship
- Subtype relationship
- Many-to-many relationship
- Recursive relationship

An identifying relationship is a relationship between two entities in which an instance of a child entity is identified through its association with a parent entity, which means the child entity is dependent on the parent entity for its identify and cannot exist without it. In an identifying relationship, one instance of the parent entity is related to multiple instances of the child. ERwin draws, in IDEF1X notation, an identifying relationship line as a solid line with a diamond or a filled circle at either end of the line.

A non-identifying relationship is a relationship between two entities in which an instance of the child entity is not identified through its association with a parent entity, which means the child entity is not dependent on the parent entity for its identify and can exist without it. In a non-identifying relationship, one instance of the parent entity is related to multiple instances of the child.

A subtype relationship connects an entity that defines the category and two or more additional entities that define each of the elements of the category. The parent entity of the category is considered the supertype and each child entity is considered a subtype.

A many-to-many relationship is a relationship between two entities when each instance of the first entity can be related to many instances in the second entity, and vice versa. ERwin draws, in IDEF1X notation, a many-to-many relationship as a solid line with a solid dot on both the child end and the parent end.

A recursive relationship is a non-identifying relationship between two entities or tables that represents the fact that one company can own another company. In this type of relationship, the parent entity or table and the child entity or table are the same. You can use ERwin to create these two types of recursive relationships.

The following are descriptions of entities used in the entity relationship diagrams for EIM&DSS.

Entity	Definitions
Affected Environment	This entity describes the environmental setting including all environmental, social, economic, and cultural issues, as well as source and target responsibilities for each phase.
Agency of Ownership	This entity is the agency that owns the transportation assets.
Alternative	This entity describes one of a number of specific transportation improvement proposals, alignments, designs, options, etc,. in a study. Following detailed analysis, one improvement alternative is chosen for implementation.
Analysis Method	This entity describes all available methods that can be used to analyze different alternatives for the implementation of a transportation PPP&OM object. This is a super entity and it is further described by its three sub entities: Expert, Model, and Table Look Up.
Analysis Option	This entity lists all analysis options for the implementation of a transportation PPP&OM object. It combines all alternatives to be considered together with different scenarios.
Anchor Point	This entity lists all points on or near a network that represent "ground truth."
Anchor Section	This entity lists all sections of a link, both ends of which are anchor points.
Asset	This entity lists all transportation asset for which the owner agency is responsible.
Cartrographic Representation	The entity lists all cartographic projection and scales.
Citizen	This entity is a type of stakeholder represented by voting members of the public and/or users of transportation.
Constraint	This entity describes significant resources, facilities, or other features or study areas located in or adjacent to an existing or proposed transportation corridor that serve to restrain, restrict, or prevent the ready implementation of a proposed transportation improvements in a given area. It may include natural or physical resources, important structures, communication facilities, or topographic features.
Decision Analysis	This entity contains the decision analysis results for all considered alternatives under different scenarios. Each alternative is evaluated with respect to a specific environment issue. The results are aligned under predefined performance measures.
Decision Maker and Elected Official	This is a sub-type entity of "Stakeholder". It describes all transportation decision makers and elected officials that are involved in the process of planning and implementing a transportation PPP&OM object.
Environment Issue	This entity provides a list of specific environmental issues that are related to an environmental area. There issues are typically included for environmental impact study for a transportational development project. For example, the environmental issues can be population, ethnic characteristics, neighborhoods in the social environmental area.

Entity	Definitions
Environmental Area	This entity provides a list of environmental areas that are usually included for environmental impact analysis for a transportation development project. For example, the environmental areas can be social, economic and land use, cultural resources, farmlands, and wetland.
Environmental Regulatory Agency	This is a sub-type entity of "Stakeholder". It describes all environmental regulatory agencies that are involved in the process of planning and implementing a transportation PPP&OM object.
Expert	This entity is a sub entity of Analysis Method. It describes available expert system applications that can be used to improve the quality of decision analyses.
Interest Group	This is a sub-type entity of "Stakeholder". It lists all groups that may have certain interests in the process of planning and implementing a transportation PPP&OM object.
Legal Requirement	This entity is a type of requirement and is statutory in nature.
Linear Datum	This entity lists all methods for measuring distance as an elapsed linear measure.
Linear Referencing Method	This entity lists the names of all linear referencing methods.
Link	This entity consists of the links of a transportation network.
Maintenance Activity	Describing a planed maintenance related activity which cover infrastructure, facility, vehicle, and equipment maintenance. In the case of highway maintenance, the activity will include pavement and bridge maintenance, sign work, striping and markings, guardrail repair and replacement, drainage work, vegetation management, rest area maintenance, maintenance of weigh stations, and snow and ice control.
Model	This entity is a sub entity of Analysis Method. It describes all models that can be exercised to support the decision analysis for the transportation PPP&OM alternative analysis. An model can be a simulation program, an analytical procedure, a decision support system, and a management system.
Network	This entity is a single or multimodal transportation network.
Node	This entity is a node of a network.
Operational Activity	Describing an operation activity that can include real-time traffic management involving ITS, emergency response, and daily passenger and freight operations such as subways, airport terminals, and port activity. Operations may include traffic related activities that are sometimes included in the maintenance program such as installation, repair, and replacement of signs as well as striping and marking operations.
Performance Measure	This entity identifies the appropriate performance measures to be used for decision analysis that is to be performed for a transportation PPP&OM object at a particular phase.

Entity	Definitions
Performance Measure Category	This entity describes major types of performance measures that can be used to help decision makers evaluate current and future options (i.e. alternatives) and actions pertinent to whatever level of decision making is relevant to a particular decision maker, customer, or stakeholder. Performance measures can generally be grouped into four classes: net value added, outcome, output, and input and resource.
Permit	This entity lists all types of permits that a transportation agency needs to prepare and file with respect to different kinds of environmental requirements.
Plan	Describing key characteristics of a transportation plan such as the purpose of the plan, the type of plan (strategic, regional, policy, etc.), current status, and its potential funding source.
Policy Requirement	This entity is a type of requirement and consists of a policy.
PPP&OM Object Location	This entity is the location of a Plan, Program, Project, or O&M activity.
PPP/OM Object Phase	This entity describes different phases of a transportation planning and operation object. For example, it can describe the life cycle development phases of a project from initial planning to construction.
Program	Describing key characteristics of a transportation program such as program type, current status, program period, and its potential funding sources. The program can be single and multiyear modal and multimodal/intermodal.
Project	Describing key characteristics for the development of a transportation project such as project location, boundary, schedule, current status, and general permit requirements.
Public Communication	This entity describes the communication materials developed to support a public involvement plan. The material can be a brochure, public letter, or a presentation.
Public Involvement Plan	This entity describes the plan that coordinates events and informational materials geared at encouraging the public to participate in the Transportation Project Development Process. A successful Public Involvement Plan facilitates the exchange of information among project sponsors and outside groups and the general public, and includes meetings, surveys, committees, and presentations. Sometimes, a public involvement plan is developed to address the concerns from a particular type of stakeholders.
Public Involvement Process	This entity records specific processes and actions taken under a public involvement plan. An public involvement process is conducted by transportation officials designed to facilitate participation in the decision-making process and to assist the public in gaining an informed view of a proposed project at any level of the transportation project development process. An good example of this is the Public Information Meeting.

Entity	Definitions
Record of Decision (ROD)	This entity identifies the alternative selected in the final EIS, the alternative considered, measure to minimize harm, monitoring or enforcement programs, and in itemized of commitments and mitigation measures. It also contains the information for the ROD document prepared by the Division Office of the FHWA that presents the basis for selecting and approving a specific transportation proposal that has been evaluated through the various environmental and engineering studies of the Transportation Project Development Process.
Regulatory Requirement	This entity is a type of requirement and addresses a regulatory requirement corresponding to a particular issue.
Requirement	This entity describes all kinds of requirements that are required to fulfill with respect to an environmental issue during the process of planning and implementing a transportation PPP&OM object. It also identifies if any kind of permit is required.
Requirement Compliance	This entity contains information on compliance with regulations, permits, mitigation or enhancement requirements based on the selected alternative and the requirements on the affected environment. It also has the information on compliance schedule and responsibilities.
Requirement Commitment	This entity describes the commitment made by the transportation agency to fulfill legislated and regulated reactive environmental policies. It also contains the information about how the agency is going to achieve the commitment.
Scenario	This entity describes all scenarios created to be used in evaluating different alternatives. The scenarios represent different possible situations and considerations that a transportation PPP/OM object can be implemented.
Stakeholder	This entity contains a list of customers and stakeholders that consist of: transportation decision makers and elected officials, citizens and public interest groups, environmental regulatory agencies, DOT management, planners, program managers, project managers, operations managers, maintenance managers, environmental analysts, modal managers. It is a supertype entity and is further described by its three sub-type entities: Citizen, Interest Group, Decision Maker and Elected Official, and Environmental Regulatory Agency.
Stakeholder Interest	This entity describes concerns from stakeholder and their roles in decision making during the planning and implementation process of a transportation PPP&OM object.
Stewardship Commitment	This entity describes proactive, comprehensive environmental conservation and protection efforts made by the transportation agency through partnering with stakeholders.
Stewardship Compliance	This entity contains information on compliance with stewardship commitment, including compliance schedule and responsibilities.
Table Look Up	This entity is a type of analysis method and consists of a table look-up of impacts.

Entity	Definitions
Transportation PPP&OM Object	This is a supertype entity that represents a generalized transportation planning and operation object. It describes general information applicable to all its subtype entities: Plan, Program, Project, Operation Activity, and Maintenance Activity.
Uncontrollable Factor	This entity is a factor outside the control of the owner agency.

Conceptual EIM&DSS Data Model for the NCHRP Project 25-23

